

From detection to action:

The Role of Remote Sensing in Shaping Marine Plastic Litter Policies and Innovations

Results and Recommendations from the Plastic Litter & Remote Sensing Discovery Programme











Authors

A report prepared for the Smart Sustainable Plastic Packaging Challenge

Authors

Luca Budello	Innovate UK Business Conr
Denise Goldsmith	Innovate UK Business Conr
Emily Duncan	Arribada Initiative
Imogene Napper	Arribada Initiative
Anne Dangerfield	Arribada Initiative
Alasdair Davies	Arribada Initiative
Catherine Greene	The Satellite Applications C
Andy Norris	The Satellite Applications C
Sally Beken	UK Circular Plastics Networ

For citations please use...

Innovate UK Business Connect, Satellite Applications Catapult and Arribada Initiative (2024). The Role of Remote Sensing in Shaping Marine Plastic Litter Policies and Innovations.

nect

nect

Catapult

Catapult

ork



Contents

Foreword **Executive Summary** Introduction Methodology **Survey Results** Workshop Results Discussion Findings Recommendations References Website Links Appendices

Disclaimer

The findings and recommendations represented in this document were produced following an online survey and series of workshops involving independent stakeholders (Industry, NGOs, Academic/Research, Gov & Other) and the recommendations are a representation of their discussions and views.

Foreword

Confronted with the alarming reality of plastic pollution, up to 8.8 million metric tons of waste annually is estimated to enter our oceans, the threat to our ecosystems, wildlife, and health is undeniable.

The adage "you can't manage what you can't measure" holds particularly true in this context. To safeguard our planet, oceans, and health, the deployment of remote sensing and earth observation technologies is crucial. These geospatial technologies play a pivotal role in realising the 2030 Agenda, the Paris Agreement, and the Sustainable Development Goals, forming a cornerstone in the battle against the triple planetary crisis of climate change, biodiversity loss, and pollution. We need not only more data from remote sensing technologies but also better data infrastructure and analytical frameworks to transform it into actionable intelligence. Data should lead to action, and in the face of today's complex, multifaceted global plastic litter challenge, the "Plastic Litter and Remote Sensing Discovery Programme" aims not only to understand the role of remote sensing in the measurement, tracking, and monitoring of plastic litter but also explores how these insights can shape plastic litter policies and innovations.

Through the findings of this report, we Their contributions have not only enhanced hope to scale up solutions, inform actions, our understanding but also opened doors expand existing programmes, strengthen the for significant advancements in this field. ecosystems of innovation, and develop new We extend our deepest gratitude to all initiatives to unlock transformative actions the individuals and organisations whose on the ground. The Plastic Litter and Remote collaborative efforts have been crucial in propelling this project forward, providing Sensing Discovery Programme, an initiative funded by UKRI's Smart Sustainable Plastic invaluable insights that have refined our Packaging Challenge, delivered by Innovate approach to leveraging remote sensing data UK, and supported by partners such as and technologies for policy development and Innovate UK Business Connect, the Satellite market growth. Applications Catapult, and the Arribada Finally, heartfelt appreciation is extended Initiative, embodies our urgent and critical to the dedicated team whose relentless response to this crisis.

The findings and recommendations highlighted in this report are a testament to the extraordinary expertise, passion, and commitment of everyone involved, particularly those who engaged in our workshops and surveys.




Finally, heartfelt appreciation is extended to the dedicated team whose relentless efforts have been instrumental in rolling out the programme, collecting data, analysing inputs, and compiling this report.

With gratitude,

Luca Budello

Knowledge Transfer Manager, Geospatial Innovate UK Business Connect



Executive Summary

Data gathered through remote sensing has begun to play a role in identifying and monitoring plastic litter. However, organisations trying to mitigate the plastic litter problem are hesitant to rely on data and results from remote sensing studies. Encouraging the wide-scale adoption of remote sensing studies necessitates a careful evaluation of remote sensing technology capabilities, specific end-user needs and funding considerations. Innovate UK, the Arribada Initiative, and the Satellite Applications Catapult (SAC) conducted a series of scoping activities to gather valuable insights into the use of remote sensing for plastic litter monitoring and its integration into policymaking and industry practices.

We conducted an online survey and facilitated two workshops with academics, industry, government officials, and NGOs. We also consulted companies and performed a limited literature review to explore the commercial potential of using remote sensing to detect and monitor plastic litter. Although quantifying the economic scope remains challenging, the findings indicate a growing market potential for remote sensing applications in plastic litter management.

Results from the scoping activities showed that, while current remote sensing technology has the capacity to detect plastic litter, especially in large aggregations, several limitations exist:

- The low spatial resolution of satellite sensors can make it difficult to consistently detect smaller litter items, often registering them as sub-pixel spectral signatures.
- 2. The diversity in plastic litter characteristics e.g., colour, shape, and polymer composition further complicate litter detection, especially when weathering alters hyperspectral signatures.
- 3. There is currently no single sensor capable of consistently and accurately monitoring plastic litter in all marine environments.
- 4. There is a shortage of vital, in-situ, validated observations of marine plastic to ground truth remote sensing interpretations and any existing ground truthing observations have numerous uncertainties.
- 5. The remote-sensing and plastic litter community is currently fragmented and has no method of standardisation, making it difficult to compare studies or interpret their data together within a regional or global context.
- 6. Ultimately, participants voiced that these limitations often prevent remotesensing study results from being applied to policies that support monitoring, regulation, and solutions for plastic litter.

The scoping participants consented that scaling the use of remote sensing technologies for monitoring, measuring, and tracking plastic litter hinges on fostering a functional market. Such a market would accelerate product adoption and overcome technical obstacles that currently undermine trust. To achieve this, participants suggested:

- The sector must adopt a standardised framework, supported by policy incentivising and managing the reduction of plastic waste akin to the carbon credit market.
- 2. Introduce mandatory reporting regulations and introduce new market instruments like carbon offsets to stimulate demand for new products, spur innovation, and catalyse industry investment.
- Creating new policies that enforce ESG-compliant transparency, coupled with financial incentives, can empower voluntary industry actions and effectively address the varied challenges associated with the adoption of remote sensing for plastic litter monitoring.

The scoping activity participants highlighted several opportunities to address the plastic litter issue through the improvement of remote sensing technology capabilities. With more investment, these technologies have the potential to substantially contribute to evidence-based policy decisions and offer scalable solutions for efficiently monitoring plastic litter. Participant suggestions included:

- 1. Identifying sources of plastic litter into the marine environment.
- 2. Investigating the relationship between extreme weather events and plastic litter discharges.
- 3. Understanding landfill and river run-off positioning to avoid leakage into the environment.

However, participants noted that achieving these objectives requires higher resolution data with improved spatial, spectral, and temporal capabilities, which can feed into predictive models to help policymakers take proactive measures. Finally, they suggested that a suitable future system utilising remote sensing technologies could help verify the effectiveness of implemented policies and build a more holistic picture of plastic litter's impact on the marine environment.

Based on the scoping activity outcomes and to support the innovation and adoption of remote sensing for plastic litter detection and monitoring, we outline a roadmap that aims to accelerate the development of technologies across varying TRLs, fostering a supportive environment for market readiness and collaboration. Our recommendations, in line with Innovate UK portfolio of products, aim to leverage existing products to support the remote sensing sector's growth.



Our suggested two-tiered funding framework comprises a 'Kick Starter' for early-stage feasibility and proof of concept and a 'Major Projects' for market demonstrator and scaling commercial solutions. Adopting tested frameworks like the Contracts for Innovation in collaboration with DEFRA, or other interested public sector partners, can help to stimulate academia-industry partnerships and leverage public sector procurement, driving both policy evolution and market-led innovation.

This cohesive strategy not only enhances the UK's environmental monitoring capabilities by remote sensing but also positions UK plc as a leader in the global mitigation of plastic pollution, leveraging cutting-edge technology. In anticipation of policy shifts like the UN Global Plastics Treaty, investing in such innovation programmes will place UK plc at the forefront of an emergent new global market. This strategic position promises competitive advantages, economic expansion, and the advancement of highskilled job sectors, potentially contributing to the levelling up agenda. With a commitment to environmental stewardship and the potential to shape international policies, the UK is poised to foster a legacy of sustainable economic development and global innovation leadership.


Introduction

Remote Sensing and Plastic Litter Monitoring

Remote sensing (RS) is the leading The use of satellite remote sensing to detect plastic in different environments is relatively technique for collecting high-quality, new and has a variety of challenges. These standardised optical imagery at a global scale (Bierman et al., 2020). The three challenges are attributed to limitations main remote sensing platforms for in available data's temporal, spatial, identifying marine plastic debris are and spectral characteristics. However, waterborne proximal spectrometers, such spaceborne data acquisition is advancing as autonomous underwater vehicles rapidly due to its global spatial coverage, frequent and consistent observations, high (AUV), airborne craft, including unmanned spatial resolution, available range of sensors aerial vehicles (UAVs), and spaceborne satellites. In addition, near-shore debris can (including multispectral and hyperspectral be monitored using in situ, vessel-based data), improved accessibility, and ability photographs (Papachristopoulou et al., 2020), to integrate with other data sources. This ground-based photographs, video footage report will primarily focus on the use of and digital camera photographs (Kataoka et space-based sensors, owing to their ability al., 2012). In this report, we define "remote to provide consistent global data across sensing" as 'the method of obtaining large geographic areas. information about objects or areas from a Plastic detection often relies on nuanced distance, typically from satellites, drones and spectral characteristics, which may other airborne and waterborne platforms'. require more spectral bands for accurate We also define "plastic litter" as 'plastic identification. A trade-off is required to strike products that have been discarded, disposed a balance between spatial and spectral of, or abandoned'.

1

Plastic detection often relies on nuanced spectral characteristics, which may require more spectral bands for accurate identification. A trade-off is required to strike a balance between spatial and spectral resolution when selecting remote sensing platforms for plastic litter identification. While satellites like Landsat 8 offer free and open access to 9 spectral bands, a moderate 30-metre spatial resolution, 16-day temporal resolution, and global coverage, they may lack the spectral sensitivity needed to precisely identify plastic (*Bierman et al., 2020*). Landsat data have previously been used to analyse the heat generation in landfills compared to the immediate surroundings (Gill et al., 2019) and has been used for the spatial estimation of agricultural plastic waste by satellite images (Lanorte et al., 2017). Commercial satellites, like SkySat and RapidEye, offer fine spatial resolutions between sub-metre to 5 metres, but are limited to between 3 and 5 spectral bands and the data can be expensive to obtain (Bierman et al., 2020). As such, they too may lack the spectral sensitivity needed to precisely identify plastic. Currently, researchers and practitioners must carefully evaluate their project objectives and prioritise either spatial or spectral characteristics to meet their specific plastic detection needs. Advances in remote sensing technology continue to offer solutions for improving plastic detection and monitoring, enabling more effective environmental conservation efforts.



The Sentinel-2A and 2B Earth Observation satellites, launched by the European Space Agency (ESA) in 2015 and 2017, have substantially enhanced resolution capabilities, making it possible to identify macroplastics from low-earth orbit (Bierman et al., 2020; Sasaki et al., 2022). The Sentinel-2 satellites are equipped with a 12-band multi-spectral instrument (MSI) sensor, initially designed for terrestrial applications, and offer global coverage of coastal waters with revisit times every 2 to 5 days. Moreover, their high spatial resolution of up to 10 metres enables the detection of relatively small features and objects within the marine environment, such as river plumes, boats, and patches of macroalgae.

Additionally, the spatial and spectral resolution of Sentinel-2 is adequate to differentiate macroplastics from natural sources of floating debris and even from seawater itself. Despite these advances, remote sensing continues to have challenges. For example, reliably detecting small plastic particles or microplastics is beyond the limitations of today's sensor technology.

It is still difficult to classify plastic materials To gather information on how remote and distinguish them from natural debris. sensing is used to understand, monitor, Image quality and analysis can also and mitigate plastic litter and how remote be affected by atmospheric and water sensing studies may inform policies about conditions such as cloud cover or water plastic litter mitigation, we conducted a turbidity. There are also limitations with series of scoping activities with academic remote sensing researchers, companies the regions covered by today's satellites, with typically only coastal waters being using remote sensing to monitor plastic captured, leaving vast swathes of the ocean debris, and policymakers. We gathered this information through an online survey and a being un-imaged at a suitable resolution and cadence. Several hyperspectral satellite series of workshops revolving around three constellations are planned for 2023 - 2025 pillars: that could provide many more spectral (1) innovation, bands. Companies HySpecIQ, Pixxel and (2) policy, and Xplore are planning sensors that can achieve (3) intervention. 5 metre (or better) resolution, which could greatly improve the classification of plastic This report captures the discussions and materials in a marine environment. recommendations that resulted from the scoping activities.



Potential Market Opportunities

Between 1.1 MT and 8.8 MT of mismanaged plastic litter enter our oceans annually (Jambeck et al., 2015, Lau et al., 2020) and, without intervention, those values could increase by an order of magnitude by 2025 (Jambeck et al., 2015). It is estimated that this marine plastic pollution has already resulted in an economic loss of between GBP £4.9 to £15.6 billion for over 87 coastal countries (Deloitte, 2019). Efforts such as marine debris clean-up programmes, mechanical cleanup of the floating plastics, and voluntary buy-back programmes have cost between GBP £1.1 billion – £17.32 billion, inclusive of the European Union's annual spend of GBP £511 million on the coastal clean-up of its territory (CBD High-Level Panel., 2014).

Despite the high economic loss and plastic litter clean-up costs, we haven't fully studied the plastic litter cycle from upstream sources of plastic to their eventual downstream aggregations (Bank et al., 2021). Numerous uncertainties still exist around detecting and monitoring plastic litter, partly due to methodological inconsistencies in sampling, analyses, and reporting. It is also currently challenging to combine data across large spatiotemporal scales (Lau et al., 2020). An earth-systemlevel plastic observation system, in which remote sensing techniques could play a key part, could help us understand the plastic litter cycle and mitigate the amount of marine plastic litter (Bank et al., 2021).

The growing issue of plastic litter is garnering more legislative and policy support. However, for policy to be effective, it's crucial that policymakers identify the fundamental problems and desired goals related to plastic litter. This could be achieved by focusing on a limited, simplified set of indicators (*Alpizar et al., 2020*). Remote sensing could provide valuable data and insights informing the knowledge gaps required to guide policy decisions and implement mitigation (*Bank et al., 2021*).

In response to this climate, several companies have recently launched commercial services to identify, monitor, and/or track marine plastic litter with remote sensing methods (SkyflowX, Plastic-i, Argans, Pixalytics, Vito Remote Sensing). While this new market could aid plastic clean-up and policy-making efforts, quantifying the market value is difficult because it is an emerging market with little to no historical revenue information and lacks clear market customers. Furthermore, many companies operating in this space are mission-focused, tackling the plastic litter problem as a core part of their ethos and envisioning the creation of a functioning market to foster sustainable economic arowth.

Nascent market analyses by recently started companies (pers comm) revealed that the few known customers may be reluctant to adopt remote sensing commercial services for several reasons:

- Among the potential market customers, plastic clean-up is currently prioritised over plastic detection and monitoring.
- Clean-up organisations may lack the budget for more expensive remote sensing services.
- Regulatory agencies are hesitant to trust the results from remote sensing technology.



Despite these market challenges, the European Union (EU) has recently supported programmes that emphasise plastic litter detection and monitoring such as LifeLema, The Marless Project, and Preventing Plastic Pollution. Additionally, new legislation and regulations such as the UN Plastic Treaty, the EU Marine Strategy Framework Directive, the EU Plastics Strategy, alongside initiatives like the UN sponsored Global Partnership on Plastic Pollution and Marine Litter (GPML) Digital Platform are creating a growing need for enhanced plastic detection and monitoring, an area where remote-sensing methods can be particularly effective over large geographies.

These actions suggest that market opportunities for remote sensing in plastic litter monitoring may be increasing even if the market opportunity cannot yet be quantified.



Methodology

Survey

Between 14th June - 5th September 2023, we conducted an online survey. We identified potential participants for this survey using Innovate UK, Arribada Initiative, and SAC existing contacts and a comprehensive literature review of published articles on remote sensing and plastic litter.

We searched ISI Web of Knowledge, Scopus and Google Scholar for the terms plastic pollution, plastic litter, and marine debris in conjunction with remote sensing, satellite, drone, UAV, and sentinel. We targeted researchers who use remote sensing to understand plastic litter, companies who use remote sensing to monitor plastic litter, and those who create policies around plastic litter mitigation (for a list, see **Appendix A**). We employed respondent-driven sampling to reach an appropriate number of respondents while avoiding potential sampling biases (*Newing, 2011*).

Our survey had 12 questions with both open and closed responses. We have provided the survey questions in **Appendix B**. The survey clearly defined 'remote sensing' and 'plastic litter' as used in this scoping study. We categorised the open-response questions about challenges and priority actions using an inductive approach. We identified summary themes in the answers to openresponse questions by directly examining the data (*Elo & Kyngäs, 2008*) instead of having predefined categories.

Workshops

We facilitated two workshops to gather information from experts on how remote sensing is used to detect, understand, and monitor plastic litter and how that information may inform policies about plastic litter mitigation. Additionally, we also aimed to identify the current challenges surrounding remote sensing techniques for plastic litter studies and using study results to inform policy. The recording of the workshop is available to the public at vimeo.com/846600857/e4fb6f9b3c

Workshop 1

Workshop 1 was held on 18th July 2023. A total of 153 people registered for the workshop and 79 attended. Demographics of attendees were UK and globally based with participants from India, Germany, Portugal, Turkey, Belgium, UAE, Maldives, Malawi, Spain, Brazil, Democratic Republic of the Congo, Vietnam, Greece and the Maldives. This diversity in participation enabled a rich exchange of insights and experiences and a global view of initiatives and policies.

Registrants interested but unable to join the workshop on the day included delegates from USA, Costa Rica, South Africa, Kenya, Finland, Nigeria, Romania, Iran, China, Togo, Switzerland, Mauritius, Nicaragua, Japan and Ghana.

The workshop aimed to address critical guestions related to plastic litter and our three pillars of Innovation, Policy, and Intervention. During the workshop, chosen experts from academia, industry, and policy presented case studies (see Appendix C for two highlighted case studies). They then participated in panel discussions driven by responses to a live survey given to all the workshop attendees. We used the online interactive presentation software Mentimeter to coordinate the live survey and record all responses (14 questions; see **Appendix** D). We also captured experts' responses and insights during the panel discussions through comprehensive notetaking. We noted question and answer responses from all the workshop participants using live chats and 'chat box', which were active throughout the workshop.

Workshop 2

Workshop 2 was conducted on 19th September 2023. A total of 31 people registered and 24 attended. This workshop entailed more in-depth explorations of remote sensing techniques and challenges with a carefully curated group of participants who had previously attended Workshop 1. Themes discussed in the Workshop 2 were based on the major themes we identified as arising during the survey and Workshop 1. For this workshop, we used an online collaborative whiteboard called 'Miroboard' that allows multiple users to work together in real time on a virtual canvas. Using this platform, we asked the participants a series of questions and they responded by free-writing answers. We then grouped the answers into similar themes and held fullgroup discussions about those themes and identified issues. For this report, we pulled data and information from the participants' Miroboard responses and comprehensive notes we took during the discussions. We have provided images of the Miroboard in Appendix E.



Survey Results

Respondents

There were 60 respondents to our 12-question survey. Researchers were the largest proportion of respondents (47%, n=60). Other respondents were stakeholders from industry, NGOs, government and other organisations. Most respondents focused their work on the UK (Fig. 1a) or globally (Fig. 1b). The remaining respondents focused their work on other countries, with 13 different countries mentioned in total.

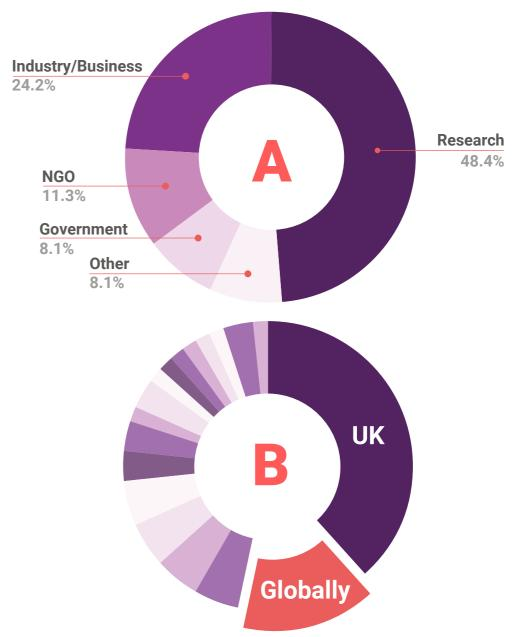


Figure 1

a) The field of work respondents are in (e.g., researcher, industry, government), b) The country in which respondents' work was based or the country it primarily affected. (n=60).

Remote Sensing in Shaping Marine Plastic Litter Policies and Innovations

A large proportion of respondents focused on either 'Product/Service' development (25%, n=60) or 'Technology' (25%, n=60; Fig. 2). However, most respondents stated that they worked within 'other' fields. When asked to describe "other", their responses included:

- 1. Machine Learning Algorithms.
- 2. Policy development.
- 3. Integrating remote sensing into local ecological knowledge and oceanographic models to inform businesses, communities, or government.
- 4. Manufacturing carbon-negative products from plastic packaging waste.
- 5. Finding correlations and collaborations.

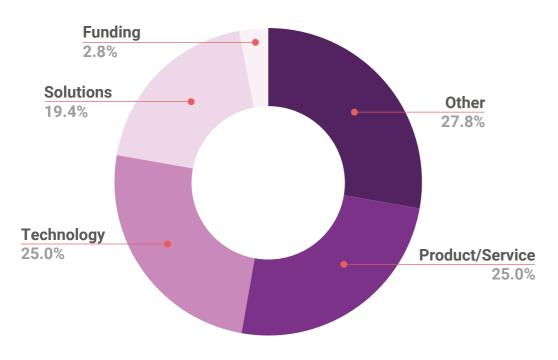


Figure 2 The respondents focus of work (n=60) When asked in an open-response question which remote sensing techniques or data analysis methods the respondents used or are developed, they responded:

- 1. Al and Deep Learning Models (highest proportion answer).
- 2. Image and data analysis development.
- 3. Environmental monitoring.
- 4. Using RFID (Radio Frequency Identification) for remote sensing.
- 5. Spectral classification and spectral similarity analysis.
- 6. IR spectroscopy/mixing.
- 7. Python, ML, SQL.
- 8. Thermal Infrared Sensing.



Stakeholder Groups

Respondents were asked for which stakeholders they create or investigate guidance, ideas, actions, or policies focused on plastic pollution and remote sensing techniques ("yes/no" questions, n=60). Participants were allowed to select more than one category. The highest proportion of the group responded with academia and research (63%; n=38), followed by industry (50%; n=30), government (42%; n=25) and NGOs (30%; n=18; Fig. 3).



Figure 3

Stakeholder respondents create or investigate guidance with (n=60).



We believe the focus on academia/research However, while academia plays a crucial suggests a strong emphasis on generating role in generating knowledge, industry, government, and NGOs often play vital roles knowledge and understanding the fundamental aspects of remote sensing for in implementing that knowledge through plastic pollution detection. Additionally, the policies and actions. A gap in knowledge transfer and lack of communication between focus may be because remote sensing is an emerging field primarily made of researchers all stakeholder sectors may impact research looking to generate knowledge. This could be being translated into real-world solutions. a positive sign that scientific understanding Fortunately, the number of participants is advancing to solve plastic litter problems.

Fortunately, the number of participants from government and industry may indicate a growing focus among stakeholders on applying technology to address and solve environmental challenges.



Funding Interventions

When asked where funding should be prioritised ("yes/no" questions, n=60), respondents primarily selected new technology (62%; n=37) and awareness (52%; n=31; Fig. 4). Note that the respondents were allowed to choose more than one category. The high number of participants selecting 'new technology' could reflect the high number of academic attendees who may be most interested in R&D. However, the responses for feasibility studies (42%; n=25), policy/action (38%; n=23), and new products (38%; n=23) highlighted that a substantial proportion of respondents understood the practical applications of remote sensing technology and were seeking solutions for both policy formulation and product innovation.

Intervention Type

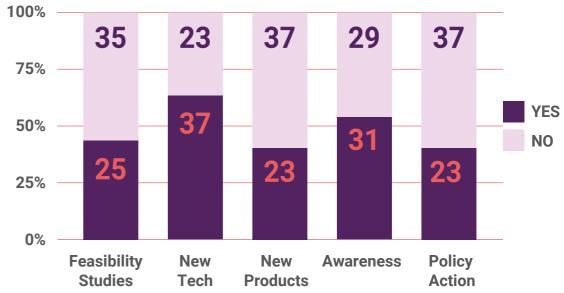


Figure 4 Respondents prioritisation for funding interventions (n=60)

The participants' focus on funding new technology implies that they believe R&D can improve the efficacy of remote sensing techniques for plastic pollution detection.

However, since several participants' answers also focused on applying the results of remote sensing studies, we believe that a comprehensive approach to solving plastic litter problems is required. This approach should encompass considerations beyond R&D, such as the necessity for policy development, product creation, and feasibility studies.

Challenges

With an open-response question, we asked participants what they thought were the current top three challenges to working in their area of remote sensing and plastic litter. Our qualitative analysis of the responses found seven main themes: technical method development, data & equipment accessibility, data resolution & spatial scales, ground truthing, plastic litter characterisation issues, policy use, finance (see Fig. 5 & Challenges Themes.)

Technical method development

A number of respondents highlighted challenges with data collection and analysis method development. They noted that the absence of method standardisation often hampers comparing the results of remote sensing studies and inhibits global data compilation. They also reported that effective processing of remotely-sensed data was an issue. As data availability increases, its processing and interpretation become more complex, demanding advanced statistical and machine-learning models. Additional problems they reported were a lack of information and data synergy with results and processing tools spread across several, and often independent, platforms.

Data & equipment accessibility

Some respondents see the lack of openaccess data as a barrier to developing advanced computer-based data analysis techniques. Access to alternative data resources and a lack of equipment accessibility, i.e., high-resolution satellite data resources or equipment to capture hyperspectral data, especially in the infrared bands, are currently lacking. A few participants reported experiencing government permit restrictions on remote sensing as well as restrictions on sharing information with researchers from other countries.





Data resolution & spatial scales

Respondents also reported that the low Many respondents noted a real need for resolution of remotely-sensed data creates more in-situ, validated observations of challenges in monitoring plastic pollution. At floating marine litter, or ground truthing. current spatial resolutions, a lot of marine Ground truthing is important to understand litter (ML) is too small to be consistently the uncertainties around the currently detected by satellite sensors, unless it is collected data and the accuracy of remotelywithin large accumulations. This is because sensed data interpretations. much of marine litter is small compared to Despite having some open access data the satellite instrument's pixel size, and so is sets, respondents said that there are only detecting a sub-pixel spectral signature. problems labelling plastic litter and current Specifically, some noted that metre-scale ground truth "plastic-litter" information has resolution with daily coverage could help numerous uncertainties. This is exasperated train and test new analytical methodologies. with a lack of extensive sets of training

Ground truthing

Despite having some open access data sets, respondents said that there are problems labelling plastic litter and current ground truth "plastic-litter" information has numerous uncertainties. This is exasperated with a lack of extensive sets of training data for ML. One noted example was that, because optical satellites cannot take pictures through clouds, radar satellites are deployed to take the same pictures of the same locations. However, the optical and radar images are not acquired at the same time, adding a further issue when it comes to ground truthing data.

Plastic characterisation issues

Numerous respondents reported challenges with the ability to detect a range of plastic characteristics e.g., colour, shape, and composition. Firstly, microplastic-sized particles are not currently detectable using remote sensing. Furthermore, it is difficult to identify a piece of litter's type of plastic polymer using spectral data at VNIR, SWIR and TIR wavelengths. Finally, weathering alters plastic litter signatures and makes correct detection challenging, due to changed hyperspectral signatures. Overall, there is not one sensor that can monitor plastic litter in all marine environments.

Policy use

Respondents reported that getting governmental bodies and regulatory agencies to use remote sensing technologies is an issue because in practice these institutions are very concerned by remote sensing techniques being used to find waste crime and litter.

Finance

Apart from direct issues of using remote sensing data for plastic pollution, respondents also identified finding financing to develop cost-effective ways to implement plastic litter identification, the expense of purchasing or developing specific technologies and finding paying end-users for commercial products as challenges. Others reported difficulty getting government and regulatory agencies to support funding pitches or to participate in pilot/funded projects.









Policy Use





Technical method development

Figure 5

Infographic of the seven main emerging themes from survey participants responses about the current challenges to working in their area of remote sensing and plastic litter.





Plastic characterisation issues





Data & equipment accessibility



Challenges themes

Main emerging themes from survey participants responses about the current challenges to working in their area of remote sensing and plastic litter with challenge theme described and directly related quotes from respondents.



Technical method development

Challenges described

Lack of method standardisation

Tracking plastic pollution

Lack of collaboration between different stakeholders

Effectiveness of process post separation and analysis

Only surface mapping capabilities available

Quotes from respondents

"The absence of standardised methods to identify, quantify, and classify marine plastic litter in satellite images hampers comparisons of studies and global data compilation."

"Adopting appropriate long-range communication for tracking plastic."

"Lack of policy and directions from the field researchers for people working on algorithm and software developing."

"As data availability increases, its processing and interpretation become more complex, demanding advanced statistical and machine learning models."

"Sub-surface (i.e., water) detection."



Data & equipment accessibility

Challenges described

Restrictions on data availability

Lack of open access data

Equipment accessibility

Quotes from respondents

"Government permits and restrictions on remote sensing as well as restrictions on sharing information with researchers from foreign countries."

"Lack of open access data to develop advanced computer vision techniques."

"Limited access to alternative data resources & equipment, i.e., highresolution satellite data resources & equipment to capture hyperspectral data, especially in the infrared bands."



Data resolution & spatial scales

Challenges described

Imagery resolution

Identification over different spatial scales

Quotes from respondents

"Plastic litter, except for large accumulations, is small compared to the satellite instrument's pixel size and so we are detecting a sub-pixel spectral signature."

"Remote identification of plastic litter at different spatial scales."



Ground truthing

Challenges described

In-situ data for validation Labelling uncertainties

Quotes from respondents

"In-situ validated observations of actual floating marine litter concentrations, available satellite characteristics."

"Despite having some open access data sets, labelling has problems and having ground truth 'plastic-litter' information has some uncertainties."



Plastic characterisation issues

Challenges described

Microplastic detection

Identification of differing particle composition e.g., colour, polymer

Quotes from respondents

"Detecting microplastics in the ocean is tough because of their small size and diverse optical properties, which hinder remote sensing."

"Differentiation of different types of plastic litter using spectral data at VNIR, SWIR and TIR wavelengths."

"Existing radar detection techniques are unsuitable for detecting plastics."



Policy use

Challenges described

Use of remote sensing data by governmental bodies

Embedding remote sensing technology by government

Collaboration

Quotes from respondents

"Governmental bodies and regulatory agencies are keen to be tackling problems, but in practice they are very concerned by remote sensing techniques being used to find waste crime and litter..."

"Positioning the use of it to key stakeholders."

"Profession isolation. Very few people are working on developing or utilising remote sensing for mapping plastics, of the few, there are very limited (if any) opportunities in the form of conferences or workshops to allow sharing of knowledge and experiences."



Finance

Challenges described

Developing cost-effective implementation

Expensive of specific technologies

Lack of funding or paying customers

Quotes from respondents

"Ensure that EO missions are affordable, which in turn means that the Space data is available."

"Cost of UAV sensors in specific wavelengths."

"Getting Government and regulatory agency support in pitching for funding and participating in pilot/funded projects (even at no cost) e.g., looking at data collected."

Priority Actions

With an open-response question, we asked participants what they thought were the current top three priority actions, interventions, or innovations that would help improve their area of work and help understand or mitigate plastic litter problems. Our qualitative analysis of the responses found seven main themes: method standardisation, technical developments, analytic developments, identifying sources of plastic litter, collaboration, behavioural changes, funding & investment (see Fig. 6 & Priority Actions Themes.)

Method standardisation

Respondents suggested a push towards method standardisation with specific protocols and more data sharing. The recommended further investments in studies that explore and standardise data acquisition procedures and protocols for marine litter mapping. Respondents thought that the industry being accountable for developing tools with standard protocols would be a more attractive data collection strategy. Other suggestions include performing a critical review of all published papers to review the current state of the field.

Technical developments

There were numerous suggestions for technical developments and enhancement of remote sensing technologies. For example, working on the capabilities of operational UAV hyperspectral remote sensing, high-resolution SAR (Synthetic Aperture Radars) imaging in real-world locations, hyperspectral thermal wavelength sensors and making commercial remote sensing data available to researchers. Also, others suggested a satellite mission dedicated to plastic litter with appropriate sensor resolutions and more feasibility studies.

Analytic developments

Priority action suggestions for analytic developments included using new machine learning and modelling developments to increase data analysis efficiency. Using these techniques will also help to develop robust machine-learning algorithms to differentiate plastic litter from other litter. Actions that will aid this will be creating synthetic data to self-train machine-learning models, evaluating those models using real data and working on developments of proxy approaches for mapping plastics using lower-resolution optical imagery.

Identifying sources of plastic litter

Respondents also identified specific ways that remote sensing could aid in highlighting geographic regions as sources of plastic pollution. For example, remote sensing could map entire marine systems from source to sink or to identify areas of high plastic litter dumping. Remotely-sensed data could be coupled with other disciplines, like oceanographic modelling, to investigate whether there is a relationship between weather events and plastic litter discharge peaks (e.g. from river to marine coastal environment). Probabilistic oceanographic modelling could predict where litter is likely to be carried or identify marine features particularly susceptible to accumulations of litter.

Behavioural changes

Respondents gave numerous suggestions of how remote sensing could be used to encourage behavioural change. Plastic litter detection needs to be combined with action so that the knowledge is used to improve the current situation. For example, remote sensing could support plastic collection and recycling that could feed into the creation of a circular economy for plastics. Public awareness could be increased by encouraging citizen science programmes that validate plastic litter presence and ground truth remote sensing studies.


Funding & investment

Respondents identified funding and investment in research and innovation in developing cost-effective techniques and systems for remote sensing. To be able to achieve this, the community needs to direct public sector funding to the key leverage points that will have the largest positive outcome for the marine environment as well as identifying the best use cases that achieve the creation of impactful business cases. This can then be used to scale and build commercially viable solutions such as circular economy models. Respondents also thought that strong investment is needed in integrating remote sensing data with stakeholder/community knowledge.

Collaboration

A major theme emerging from suggested priority actions was further collaboration between stakeholders. Respondents spoke about feeling isolated within the field (e.g., 'profession isolation') they strongly encouraged knowledge exchange programmes, such as visits or workshops, to develop technical capacity, sharing of knowledge and experiences and reduce professional isolation.

Better communication is needed to bridge the gap between research and practical applications which are essential to effectively address plastic litter. Other respondents thought that effective collaboration could help develop actionable policies that are based on academic research. Respondents thought that policymakers should commit to supporting and utilising remote sensing technology and actively promote its possibilities.







Method standardisation

Technical developments



Collaboration

Funding &



Behavioural change

Figure 6

Infographic of the seven main emerging themes from survey participants responses about the priority actions, interventions, or innovations that would help improve their area of work and help understand or mitigate plastic litter problems.





Analytic developments



investment



Identify sources



Priority Actions Themes

Main emerging themes from survey participants responses about priority actions, interventions, or innovations that would help improve their area of work and help understand or mitigate plastic litter problems with priority action themes described and directly related quotes from respondents.



Method Standardisation

Priority Actions described

Specific protocols for promoting standardisation.

Better data sharing.

Quotes from respondents

"Invest in studies that explore and standardise data acquisition procedures."

"Less restrictions on data sharing for research purposes."

Technical developments

Priority Actions described

Enhancement of remote sensing technologies.

Increase access to technologies.

Demonstrate capabilities for detection.

Dedicated satellite mission.

Quotes from respondents

"Development of; operational UAV hyperspectral remote sensing capability, hyperspectral thermal wavelength sensors & satellite-based sensors capable of resolving plastic litter."

"Develop new sensors or make available commercial remote sensing data available to researchers."

"More access to very high-resolution SAR imaging over real-world locations of either test targets of plastic, or either, real world cases of plastic pollution."

"Demonstrate the capabilities of EO technologies for detection of plastic and mitigation by identifying source waste sites."

"Satellites only provide one source of data, and so we need to combine EO with other technologies to support the detection and mapping of plastic litter."

"Development of a satellite mission focused on plastic litter pollution with appropriate sensor resolutions (more feasibility studies like Marlise)."



Analytic developments

Priority Actions described

Increased utilisation of algorithms and modelling.

Continued development of analytical approaches.


Quotes from respondents

"Create synthetic data to self-train the model and evaluate it in real data."

"Develop robust algorithms to differentiate plastic litter from other litter."

"Investing in ML and Big Data analytics."

"Development of proxy approaches for mapping plastics using lowerresolution optical imagery."



Identify sources of plastic litter

Priority Actions described Mapping sink to source dynamics. Identify specific geographic areas.

Quotes from respondents

"Monitoring platform to identify sources of high plastic litter and areas where they are getting dumped."

"Better investigations into understanding why some areas have significant levels of plastic litter."



Collaboration

Priority Actions described

Collaboration between stakeholders. Integration in policy.

Knowledge Exchange.

Quotes from respondents

"Collaboration with technology partners to innovate a device to monitor and recycle plastic litter & particle tracking modellers and surveyors in the field."

"Encourage collaborations and exchange visits. In addition, creating unique funding opportunities."

"Develop policy that uses RS data about litter (i.e., work out what the aims of the policy should be...)."

"Government/regulatory agency commitment to participate in projects."

"Creation of deliberate knowledgesharing programmes in the form of training to allow the development of the technical capacity."



Behavioural change

Priority Actions described

Raise public awareness.

Detection combined with action/ solutions.

Quotes from respondents

"More engagement of citizens in science, through the contribution in validation by plastic litter spotting."

"Quotas on plastic production and especially single use items through legislative measures, infrastructure and systems to move away from single use items), investments in developing countries' economies."

"Review of the full circular economy plastics cycle w/ a biodiversity lens. For example, a 20% reduction of plastic."

investment

Priority Actions described

Funding for cost-effective techniques.

Focus innovation.

Investment in integrating community knowledge.

Quotes from respondents

"A value chain needs to be built so there is funding for all aspects of the chain and the overall solution is commercially viable."

"Fund fundamental research into development of instruments and techniques to detect litter."

"Satellite missions dedicated to marine plastic litter observations."

"Government making certain forms of data available free to research (or subsidise its purchase)."



Workshop Results

Workshop 1 - Summary

Workshop one was structured around three core themes for using remote sensing to detect plastic pollution: Innovation, Policy, and Intervention. The workshop drew participants (n=79) from a variety of sectors, with a substantial representation from Industry/Business, constituting 44% of the total participants. The academic and research community also played a prominent role, with 36% of participants, followed by the NGO sector (10%), government entities (5%) and other sectors (5%). The workshop included presentations, case studies, and a live survey. Below we summarise the key findings and insights from workshop participants' discussions.

Technological Innovation

During the workshop, participants focused on the growing need for improvements to current remote sensing technologies. Such challenges included the guality and capabilities of both sensors and technology; 44% of respondents (n=36) in the live survey said this was the main barrier in the quality of their results.

Additionally, participants discussed that current methodologies sometimes lead to 'false positive' plastic litter detections, which can affect result reliability. Participants also discussed the need to enhance the accuracy of machine learning algorithms that identify plastic litter and the need for validation data (particularly for floating debris).

The standardisation of spectral libraries was also recognised as a complex task. This underlines the necessity for advancements in sensor technology and data analysis techniques to improve the accuracy of plastic litter detection.

Furthermore, workshop participants highlighted that there is a requirement to have dedicated satellite technology specifically tailored for the marine environment for remote sensing plastic litter detection. This is due to current satellites being primarily designed and optimised for terrestrial applications. When tasked with monitoring ocean environments, these satellites can encounter problems that can impede results, such as limited spatial resolution (hindering their ability to capture detailed data in dynamic marine environments), spectral capabilities to accurately detect different materials, inconsistent pass frequency and poor weather conditions.

Workshop participants explored alternative solutions, including using satellites like Prisma. However, it became apparent that even with these alternatives, acquiring highresolution hyperspectral data within the 10-30 metre range would remain a challenge.

Funding

Participants held diverse opinions regarding where funding should be allocated for the mitigation of plastic litter. There was no single dominant approach, which highlighted the multi-faceted nature of the problem. When participants were asked in a live survey where funding needs to be allocated to help mitigate plastic litter using remote sensing, the responses were evenly distributed across key categories. Sixteen percent of participants (n=19) favoured each of the following categories: monitoring and data collection, technology development, data access, product and service improvement, and policy development. However, at several points in the workshop, participant discussion highlighted the requirement to improve innovation and product development. Another challenge that emerged was focussed on securing the necessary funding for these initiatives.

Industry stakeholders also shared their struggles in accessing specific regulatory bodies and crucial data necessary for sustainability-related innovations. It was discussed that having access to this information can ensure that industry products or initiatives align with environmental standards and regulations. Without access to this data, industry stakeholders may find it challenging to make informed decisions for product development. These financial hurdles highlight the importance of fostering collaboration between the public and private sectors to fund research and development efforts.

End-User Engagement and Target Market

Industry experts were unsure about the exact stakeholder groups who would use and benefit from their remote sensing technologies aimed at monitoring plastic litter. They found it challenging to clearly define and understand their target audience.

This uncertainty could create obstacles in tailoring products to effectively meet the needs of the end customers. Industry experts also raised concerns about the adoption of their products by the intended users; for example, ensuring that the technology is not only effective but also user-friendly.

Participants commented that effective communication and collaboration between product developers and end-users to understand their specific needs, preferences, and challenges would address these challenges. This collaboration could help refine product features, user interfaces, and implementation processes to ensure that the technology is user-friendly and aligns with the requirements of those who will use it.

Collaboration and Multi-Stakeholder Approach

Collaboration between various sectors. including NGOs, governments, and other stakeholders, was considered important for developing remote sensing capabilities and understanding. Additionally, there was a recognition of the need for online forums, apps, and further workshops for stakeholders to collaborate and share data and insight; for example, workshops for policymakers and those in research and innovation to discuss in depth how they can assist each other was voted at 42% in favour (n=19). Collaboration with colleagues outside the UK was emphasised, as it brought diverse perspectives and resources to the table.

In the context of presenting remote sensing data for policy and guidance, diverse opinions emerged. In the live survey, participants (n=19) suggested various audiences, with national government departments (37%) being seen as central actors in policy formulation. Industries engaged in plastic waste management or reduction (32%) were also identified as key recipients of data. This was followed by international organisations such as the UN Convention on Plastic Pollution (21%) and local councils & regional policymakers (10%).

Remote Sensing in Shaping Marine Plastic Litter Policies and Innovations





Workshop 2 - "Deep-dives"

Workshop 2 consisted of an in-depth exploration of themes that were most strongly emphasised by workshop 1 participants and survey respondents. We invited a small group of research, technology development, and policymaking experts to participate in focused conversations and "deep-dives" into challenges and priority actions with the three pillars of Innovation, Policy and Intervention.

Alternatively, one participant mentioned Innovation autonomous, rather than manned, vessels have been demonstrated for use for such Ground truthing data-gathering exercises. Furthermore, Workshop participants suggested that participants suggested that data collection ground truthing effectiveness and feasibility gaps could be addressed via engaging could be increased using citizen science with citizen science. A popular idea was and collaborating with organisations to using cruise ships or recreational sailing collect in-situ data on vessels regularly vessels to collect data in areas where passing through areas where data is in-situ validation data is lacking. The data needed. Numerous ideas came from collected by citizen scientists could be participants for mounting standard camera processed with machine learning or Al systems on vessels/ships. Cameras are before going into databases (with specific already present on some fishing vessels to DOIs) accessible to stakeholders needing monitor fish stocks. Using those cameras, it ground truthing data. Citizen science may be possible to monitor any plastic litter programmes could also mitigate the coming up with the fish catches. expense of in-situ data collection.

Participants also suggested that such projects could be an alternative income stream for fishers once their fishing quotas have been reached. Participants emphasised that, to aid with satellite ground truthing, data collected by fishers should be geotagged, timestamped and combined with physical plastic samples. Getting agreements from fishers to have their locations tracked would be necessary.



Data Analytical Methods

The most promising analytical developments participants mentioned were machine learning, spectral detection and the combination of existing modelling techniques. When using machine learning software to analyse remote sensing data for plastic litter, it was noted that having automatic inputs and a user-friendly interface could ensure that those other than experts benefit from this technology.

In terms of spectral detection, participants mentioned advances in infrared sensing which could help better detect black plastic pieces. However, they stated that the most effective advances would come from looking at plastic with a multiple-sensor approach, such as combining optical image analysis with LIDAR (Light Detection and Ranging) or fluid lensing techniques. With a multi-sensor approach, researchers could produce new and refined plastic litter proxies and better correlate them with real plastic litter.

Combining data from multiple sensors could also improve the detection of biofouled plastic, which historically has been challenging. Satellite imagery could also be combined with existing oceanographic models on current/tides/waves to pinpoint potential plastic litter aggregations, produce risk maps and trace plastic litter back to its source. Participants did mention that this would need a discussion around the infrastructure needed to fuse these different data types into cohesive datasets. Moving forward, this could be very useful in creating new and well-informed policies (e.g. UN Plastics Treaty).

Standardisation

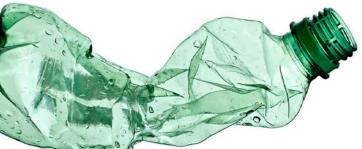
Participants discussed the importance of distinguishing clearly between "harmonising" and "standardising" remote sensing-based data collection or analytical protocols. In the academic research sector, one participant emphasised that complete standardisation is not always beneficial because having a diverse range of methodologies could advance or create a suite of viable interpretations.

However, even if data collection and analysis protocols are not standardised, it would be critical that the different approaches are comparable. Harmonising, rather than standardising, protocols could preserve method diversity while allowing research studies to be compared across organisations. The ability to compare studies could enhance stakeholders' trust in study results.



Other participants noted that there needs to be a compromise on the scale of total standardisation vs harmonisation. For example, effective standardisation should include standardising training data and validation methods for ML models. Indeed, standard formatting for Machine Learning Training datasets is already in development and there is a call to establish a minimum, quantifiable level of uncertainty that would be deemed acceptable. Participants suggested that the remote sensing community could use standards from other sectors as templates.

Further to this, participants also discussed that data infrastructure should be federated and connected to a platform via an API to ensure quality and ease of sharing between different organisations. For example, participants pointed to Digital Twins of the Ocean as a good example because it has developed standard data inputs and outputs that are easily transferable to different models.




Policy Policy needs

There was a strong consensus among participants that the remote sensing industry and academia fields have the potential to positively aid policy making by measuring the impact of policy changes and providing actionable data for evidence-based policy decisions. Remote sensing could potentially predict plastic accumulation zones or events. Within a UK context, drone surveys could complement in-situ surveys in habitats that are challenging to monitor, such as the intertidal zone. With further innovation into spectral and shape analysis these surveys could be a scalable solution for efficient monitoring.


Other initiatives that are using satellite imagery to search for plastic aggregations in coastal zones could help locate accumulations of plastic litter before it disperses. Another policy need is to understand the impact of plastic litters' presence on different species. Participants felt like remote sensing technology is transferable to biological components of the ecosystem and training algorithms can identify plastic but also potentially other important parameters. Integrating both information on plastic litter and the ecosystem can build a more holistic picture of potential impact which will lead to greater understanding.

A suitable future system utilising remote sensing technology to aid policy will have to work in a standard way to fulfil verification reporting needs, as has been seen with carbon credits previously. However, to achieve this, current assumptions about remote sensing technology and the data it collects e.g., high costs, not trustworthy or too complicated to use, need to be addressed.

Within an international context, remote sensing techniques could aid policy in reporting on future UN Plastic treaty obligations and the UK can contribute to a global vision of the plastic litter issue e.g., floating debris from satellite is a recognised UN SDG indicator 14.1.1. Therefore, there should be an aim to reflect global policy.



However, historically, despite investment into this field, there has been strong resistance to incorporate and uptake remote sensing data into policy. Participants from industry and academia felt that these remote sensing techniques must not be viewed as a substitute but as complementary to more traditional monitoring methodologies.




Technology use to support policy

Participants thought of several ways that Participants highlighted some important remote sensing technologies could provide requirements for other sectors to be opportunities to better support policy and able to support policy activities. Firstly, if plastic litter monitoring on the ocean surface innovators had advanced notice of policy (e.g., imagery to look at aggregations or river makers reporting metrics, innovators could runoff sources) and floor (remote sensing make changes aligned with these specific using underwater cameras). One idea was measures. Secondly, there needs to be clear that future work into satellite detection and consistent lines of communication and earth observation data could feed into between innovators, academics, and policy predictive models that anticipate changes in makers. Finally, policy makers should oceanic conditions, helping policymakers act consider how well innovators could access proactively. For example, promoting policies and understand policy documents. for the reduction of leakage of certain single-Suggestions to policy makers were to create use plastic items from hotspot source an easily digestible format for important locations. However, participants stressed documentation so companies or academics that to achieve this, current capabilities in can create technology and scientific spatial, spectral, and temporal resolution research that is aligned with higher level must be increased.

Some members of the workshop strongly advocated that a new satellite mission would be a good opportunity to test a multi spectral sensor detecting wavelengths attuned specifically to plastic. They also discussed that analysis of the improved imagery could be used to inform policy makers about issues such as river runoff and landfill placements.

Suggestions to policy makers were to create an easily digestible format for important documentation so companies or academics can create technology and scientific research that is aligned with higher level requirements. To help with this, the sector could take inspiration from existing models to stimulate innovation to support policy, such as a series of feasibility studies with open calls to translate policy document requirements into easily understandable challenge approaches.

del Dalamati Anna I



Intervention **Collaboration and Trust**

Participants noted three main lines of action to encourage collaboration whilst maintaining trust between industry, academia and policy making stakeholders.

Firstly, participants placed a high importance on clear, transparent, and efficient communication, to facilitate diverse approaches in remote sensing applications to mitigate the issue of plastic litter. Also clear communication and definition of certain terms (e.g., Artificial Intelligence) by industry and academic experts when trying to increase user adoption, as sometimes, in the workshop participants' experience, the use of certain terms can create nervousness around the uptake of products and services. To improve this, it will be important for companies to provide a clear description of uncertainties on measurements and explain how those measurements were produced using remote sensing techniques and analysis.

However, it is also paramount that this should be done without the companies feeling like they are compromising their unique IP. When done in balance this will aid in building trust in the reliability of results for users of the products.

The second aspect that participants discussed was the importance of a community/consortium-based approach. These "community-led" programmes would work to build trust and confidence across multiple disciplines. Then, with multiple entities working together on next steps,

Participants suggested several ways in which this could be done. For instance, creating a data management infrastructure and drafting data sharing agreements everyone involved would mutually benefit. would facilitate efficient data sharing. This A good example of a community approach could allow for intercomparison activities is the open-geospatial consortium (OGC) between different data analytic parties which where private organisations are included, have proved to be very useful for gaining everyone has governance in the system an understanding of diverse approaches and different stakeholders work on differing in other earth observation applications. elements. The current community in the Participants suggested holding workshops remote sensing and plastic litter field is very centred around trust between machinefragmented and it would be very beneficial to learning algorithm developers and data create a unifying view in the long term. users, such as policy makers.

However, before creation, it will be important Another strongly supported suggestion was to look for existing remote sensing groups the community innovators and academics (e.g., Geoblue for use of remote sensing coming together and applying different within the marine environment) with data analysis techniques to an agreed upon which plastic-litter-based topics could be dataset(s) and reviewing the outputs. This all could be done blind/independently but would engaged. Engaging in existing groups would show the current diversity of the outputs, help combat engagement fatigue as key stakeholders may already be members of what the community agrees/disagrees relevant consortiums. Some internationalwith, and a way forward to understand how level scientific task forces exist for marine to improve techniques. When considering collaboration with partners from different litter (e.g., UNEP partnership on marine litter) sectors (e.g., industry and research) it will be but nothing yet exists like this for remote sensing. These marine litter groups could important to acknowledge desired end goals provide good connections or examples for (e.g., peer-reviewed publications vs. system the remote sensing community to follow. establishment and long-term datasets) and make sure everyone is benefiting from combined project goals.

Finally, collaboration could help build trust in data from remote sensing and the processes used to gain data-driven intelligence.

Discussion

Below, we provide an overview of the key insights and considerations that we derived from analysing the outputs from the scoping activities. We believe these highlight valuable perspectives on the challenges and opportunities surrounding remote sensing and plastic litter mitigation that could inform forward actions.

Collaboration and Trust

The number and nature of survey responses and workshop discussions about significant fragmentation within the community of remote-sensing innovators highlight the pressing need for a more interconnected ecosystem. It is evident that fostering collaboration demands a concerted effort. Participants unanimously agree that a community-led programme is essential to build trust and confidence across multiple disciplines. Improved communication channels, particularly between industry and policymakers, are necessary, especially when addressing uncertainties surrounding remote-sensing study results.

At the heart of the issue lies the need to build trust and confidence across a diverse array of disciplines. Remote sensing technology intersects with various sectors, from academia to industry and policymaking. To harness its full potential, it is imperative to bridge the divides that have hindered seamless collaboration. Using the scoping activity results, we identify the follow principal issues:

- Trust in Data Quality: Many respondents expressed concerns about the reliability of the data due to the absence of standardised practices.
- Trust in Output Quality: Another common issue is a lack of confidence in the quality of the outputs derived from remote sensing, with a particular focus on openly addressing uncertainties. This scepticism stems from the absence of well-established and widely acknowledged processes for validating results, grounded in rigorous methodologies.
- Trust in Policy Outcomes: Trust in the outcomes of policy actions is essential to provide the necessary certainty for the development of new or existing markets.
- Trust in Data Partnerships: Many respondents hesitate to engage in partnerships involving the sharing of proprietary data and the intellectual property generated through such collaborations.

The critical challenge of establishing trust and confidence in remote sensing technology necessitates standardised practices, rigorous methodologies, and transparent processes, all of which are vital to unlocking the full potential of remote sensing for addressing plastic litter. To address this challenge, participants have emphasised the need for knowledge-sharing and collaboration, advocating for dedicated platforms like conferences, workshops, and online forums to share experiences, cocreate solutions, and foster collaboration. In this context they all recognised the importance of improved communication in addressing the uncertainties inherent in data, processes, and building collaborations.

This plastic community seems fragmented, and we need to build trust so we can create a unifying view that is not case **Dased**. workshop participant

Encourage collaborations and exchange visits. SURVEY PARTICIPANT

A key point is naturally quantifying the uncertainties on the results (from remote sensing data analysis) you give. In the carbon market, the downfall is that it hasn't been done historically. This feeds into the recent trust issues in that industry. We need to be clear on the initial observations you're (industry or academia) making and be clear about the methods you are using without giving away proprietary ideas and communicating **UNCERTAINTY.** WORKSHOP PARTICIPANT

User Adoption

Our scoping activities revealed that applied remote sensing data could not only create economic value but also contribute reliable source information to facilitate informed plastic litter mitigation decision-making within policy and industry. However, given the fragmentation across the ecosystem, there are a lack of holistic approaches that help bridge the gap between research and commercialisation efforts. From the scoping activities, we identify:

• Diverse Innovation Requirements:

Participants have highlighted the distinctive innovation needs within the community. Academic stakeholders are primarily focused on the development of new technologies and data science methodologies, while industry stakeholders are more concerned with addressing market challenges, product development, and creating opportunities for commercialisation.

Regulation as a Market Driver:

Regulatory measures have the potential to provide the necessary certainty and shape new markets. Understanding how regulatory bodies make decisions could stimulate the development of products aligned with the requirements for policy formulation and enforcement. Hence address a market at the other end.

Industry's Commercial Focus:

Industry stakeholders appear to prioritise customer acquisition through commercialisation activities over relying on public sector funding, indicating a strong market-driven approach.

• Supporting the Entire Value Chain: Key advice that has emerged is the

need to provide comprehensive support across the entire value chain. This support should encompass early-stage research and development, all the way to commercialisation and financing. A holistic approach holds the potential to establish a market ecosystem akin to that of carbon credits, thereby facilitating innovation and sector growth.

To address these challenges, participants have highlighted the need to address the fragmentation in the ecosystem, which is the main challenge in bridging the researchcommercialisation gap.

Key insights from participants stress the importance of addressing the diverse needs of innovators focused on low Technology Readiness Level (TRL) technologies versus those with high TRL innovation, leveraging regulation for market development, prioritising industry's commercial focus, and providing comprehensive support along the value chain, all of which are crucial for advancing remote sensing in plastic litter management.

66 We want to see a marketplace evolving around plastic like that exists around carbon.

WORKSHOP PARTICIPANT

We need to involve in-66 situ people like policy makers to communicate what types of data are needed vs what scientists are producing.

WORKSHOP PARTICIPANT

Remote Sensing in Shaping Marine Plastic Litter Policies and Innovations

A value chain needs to be built so there is 66 funding for all aspects of the chain and the overall solution is commercially viable.

SURVEY PARTICIPANT



Resource sharing

In response to the participants' clear expression of the need for an open-access data infrastructure within the remote sensing and plastic litter community, it becomes evident that collaborative efforts are essential. If diverse stakeholders, such as industry and academics, were to engage in data-sharing agreements, it would represent a significant stride toward understanding the existing remote sensing data landscape for monitoring plastic litter and identifying critical gaps. Developing a curated and openaccess data infrastructure would support innovation, while data sharing and licensing agreements would help build trust and enhance collaboration across data providers. In this way, the community can enhance the interoperability of remote sensing data, empowering new technology and software applications to effectively harness the wealth of remote sensing information.

However, it is essential to address the guestions that emerged during the workshop discussions, particularly concerning the extent and types of data that companies are willing to share, the quality of shared data, including machine learning training data, full algorithms, interoperability of different data types, and the trustworthiness of outputs for decision-making.

The suggestion to establish a communityled task force to tackle technical challenges related to data standards, licensing, sharing, and interoperability would go a long way in producing quick outputs and feedback loops. These considerations underscore the need for thoughtful collaboration to maximise the potential of remote sensing technologies in plastic litter monitoring.

> **66** Digital twins of the ocean are already trying to create data standards so scientists' data outputs could be compatible with these larger **MODELS.** WORKSHOP PARTICIPANT

Remote Sensing in Shaping Marine Plastic Litter Policies and Innovations

We must not think in isolated spaces, but if we are thinking of a whole line from research to policy, we need some kind of large-scale structure that can be shared between stakeholders and effectively managed.

WORKSHOP PARTICIPANT

Ground truthing & citizen science

A significant emerging concern from our scoping activities is ground truthing and the need for more in-situ, validated observations to comprehend data uncertainties and the accuracy of remotely-sensed data interpretations. Many participants suggested equipping vessels with high-resolution cameras to collect in-situ data (e.g., 'ships of opportunity'), particularly when location data is included (e.g., timestamped and geotagged) to aid in collecting robust in-situ data for the validation of remote sensing data and improve overall trust within the results. Ground truthing and remotely sensed data could then potentially be combined with other biodiversity impacts measures to allow for the assessment of ecological impacts of plastic litter. This wider application of such data collection would also be beneficial for policy makers. Furthermore, integrating citizen science programmes could alleviate the expenses associated with collecting insitu data for ground truthing. This therefore has the potential to engage a wide range of marine sectors with remote sensing for plastic litter i.e., tourism, leisure, operational real estate, and transport.

66 l've heard of people using cameras on vessels to look at what is at sea. Any ships could be equipped with cameras. This could give more data. workshop participant

56 Data recording on vessels is great, but we must make sure the collected data is geotagged and timestamped.

WORKSHOP PARTICIPANT

More engagement of citizens in science, through the contribution in validation by plastic litter spotting. SURVEY PARTICIPANT

Data standards

Within the scope of our scoping activities, participants consistently underscored the challenges associated with crafting robust data standards and processes to enhance data quality and facilitate interoperability. This is a crucial component for data sharing, cross-source data analysis, robust data science, and the crucial establishment of trust in analytical outputs.

From the response by the participants in both workshops and surveys, one way to tackle this challenge is to establish standards for specific application of remote sensing data that encompasses machine learning model training data, validation data, and ground truthing data. To effectively address these requirements, participants suggested developing initiatives centred on data intercomparison.

56 Standardising the format of data (remotely-sensed or ground truthing data) rather than techniques. That could help us compare and share results. It also helps with effectiveness.


WORKSHOP PARTICIPANT

Create synthetic data to self-train the model **and evaluate it in real data**. SURVEY PARTICIPANT Furthermore, in our pursuit of developing a thriving market for plastic litter monitoring, where remote sensing plays a pivotal role in informing industry and shaping policies, it is imperative that we not only address challenges related to data standards but also standardise processes that are accepted as a source of truth. For example, the carbon market applies, albeit with varied success, the Monitoring, Reporting and Verification (MRV) method which first emerged in the monitoring of deforestation for REDD+ projects.

Similar standards if applied in the monitoring of plastic litter would enhance trust in the process with the potential of opening new markets and aid policy. As one workshop respondent stated, "We want to see a marketplace evolving around plastic like that which exists around carbon."

> 66 Invest in studies that explore and standardise data acquisition procedures.

WORKSHOP PARTICIPANT



Findings

Building a Road Map for Actions by Prioritising Interventions

To construct a cogent and effective roadmap 1. Strengthening the foundation of for scaling up the use of remote sensing technologies to monitor and mitigate plastic litter, it is imperative to prioritise interventions that strengthen the core of technological innovation, propel market creation, and strengthen the ecosystem.

The rationale behind these priorities is We provide a flowchart for these ideas twofold: to catalyse the progression of in Figure 7 and more detailed findings in emerging technologies across various Appendix F. Technology Readiness Levels (TRLs) and to create a supportive environment for market receptivity, collaborative innovation, and trust in the outputs of this technology. Thus, the goals of this innovation roadmap are:

- innovation.
- 2. Supporting product development and access to markets.
- 3. Encourage cohesion of the innovation ecosystem.

1. Strengthening the Foundation of Innovation

At the foundational level, interventions are selected to transition innovative concepts through the lower TRLs, where the risk of failure is highest and the need for structured support and early-stage funding is most critical. The incubation of new technologies, particularly in the data science domain, and technology knowledge transfer from universities to industries should be encouraged through access to funding and collaborations to ensure that innovative ideas are nurtured and developed into viable technologies.

- Early-Stage Innovation Funding/ **Competitions:** Allocate grants for research in novel remote sensing technologies, specifically for plastic litter detection, with a focus on proofof-concept and initial concept validation (TRL 3-5 stages).
- Incubating Ideas Through Design **Thinking:** Empower the community interested in remote sensing and plastic litter to identify opportunities, communicate ideas clearly, and manage risks while constantly rethinking their strategies.
- Collaborative Efforts: Promote collaborative projects through funding and innovation competitions, encouraging academia-industry partnerships.

Alignment with products across the Innovate UK family

- Design Foundations: The Design Foundations grant funding programme is aimed at helping businesses engage with customers, end-users, or wider stakeholders through earlystage, people and planet centred design research to identify high-value innovation opportunities and generate more innovative products, services and business models.
- Ignite Lab: Powered by the Design Foundation programme, Ignite Labs is a new programme managed by Innovate UK Business Connect and done in collaboration with the Satellite Applications Catapult to support design thinking on challenge-led innovation. This is useful to provide a cross sector ecosystem to develop common and shared foundation on which to build innovative activities.

- Launchpads: Innovate UK Launchpads is a programme aimed at supporting emerging clusters of Small and Medium-Sized Enterprises (SMEs) in the UK. This programme could support strengthening cooperation in geographically dispersed clusters.
- Feasibility Studies: Fund collaborative feasibility studies to tackle TRL 3-5 or other type of challenges that requires collaborative efforts. For example, the "Net Zero Mobility: Feasibility studies for optimal data exchange" aims to support the sharing and exchange of data. A critical limitation found in our study.
- **Knowledge Transfer Partnerships** (KTPs): KTPs are designed to build long-lasting and mutually beneficial collaborations between academia and industry.



2. Supporting Product Development and Access to Markets

As these technologies mature, the focus shifts towards bridging the gap between technological advancement and marketready solutions. Here, the focus shifts from experimenting with new technologies to understanding the 'problem to solve'.

Developing use cases and testing technologies in market conditions can support productisation and commercialisation opportunities. In this context, market-led innovations, through challenge-led approaches and public-private partnerships, should be prioritised to ensure that the advanced technologies are marketrelevant, scalable, and trustworthy.

- Challenge-Led Initiatives: Use challenge-led approaches for higher TRL (6-9) innovations to create marketrelevant products. These challenges need to have a champion or be developed in collaboration with either a public sector organisation or end user.
- Public-Private Partnerships: Encourage collaborations between public and private sectors to catalyse match funding, leverage investments and support procurement.
- **Commercialisation Support:** Drive commercialisation through dedicated programme of activities, investment strategies and incubation.



Alignment with products across the Innovate UK family

- Innovation Exchange (IE): Innovation Exchange is a cross-sector programme managed by Innovate UK Business Connect to support innovation transfer by matching industry challenges to innovative companies from other sectors. Previous IE have also included collaborations with the Department for International Trade to support the Indian government in using technology for safer public space operation.
- Contracts for Innovation: Innovate UK Contracts for Innovation (formerly known as the Small Business Research Initiative or SBRI) helps public sector organisations to solve complex challenges by running a competitive funding opportunity, to develop and adopt new solutions and technologies. Innovate UK could work in collaboration with DEFRA to develop feasibility studies for challenge-led pre-procurement innovation. Examples of programmes like this include the IUK/Geospatial Commission's SBRI: Geospatial data to solve transport challenges and the 'SBRI - Unlocking Space for Business' in collaboration with the UK Space Agency.

- Investor Partnerships: Innovate UK Investor Partnerships aim is to stimulate research and development in micro, small, and medium-sized enterprises, while accelerating equity investment into those companies so that they can grow more rapidly through innovation.
- Space Commercialisation Engine: The engine is a programme managed by the Satellite Applications Catapults that supports innovative RS ideas through research, investigation and development of an early-stage prototype within an accelerated time scale. This process also allows access to networks of partners and looks to open investment opportunities.
- Environmental Living Lab: Managed by the Satellite Applications Catapults, The Environmental Living Lab aims to enable collaborations between the space sector and the environmental sectors, demonstrating the economic benefits of satellite-enabled technologies across real-world environments and challenges.

3. Encourage Cohesion of the Innovation Ecosystem

Lastly, this roadmap recognises the importance of building a cohesive and collaborative ecosystem for knowledge sharing, establishing a network of stakeholders, and supporting policy. By promoting knowledge exchange, regulatory frameworks, and global collaboration, the roadmap aims to inform national and international policy development, diminish the fragmentation of the ecosystem, and establish a more interdisciplinary and collaborative environment.

- Knowledge Exchange: Host events and thought leadership initiatives to reduce ecosystem fragmentation and advance trust in the technology. This includes webinars, conferences, and policy forums.
- **Global Collaboration:** Facilitate international collaborations through innovation-based challenges and policy fora.
- Policy Support: Advocate for monitoring and reporting requirements for industries contributing to plastic pollution as a catalyst to develop a market like the Carbon Market through changes in policy and innovation action.

Alignment with products across the Innovate UK Family

- Global Expert Missions (GEM): GEMs aim is to drive the UK's vision as a global hub for innovation. The GEM programme is funded by Innovate UK, and it is designed to build international collaborations with governments, societies, enterprises, institutions, and people to tackle global challenges that requires an international perspective. Their goals are: Building International Collaboration, Showcasing UK Capabilities and Providing market insights.
- Innovation Networks: Innovate UK Business Connect's Innovation Network programme aims to unite some of the best minds and greatest thinkers from across the UK in areas of innovation, development, and new technologies. Some examples of a spin out from innovation networks include the I3P, which is now an independent self-funded community governed by representatives from its member organisations.



- Global Innovation Networks: Like the Innovation Network but focused on challenges in Kenya, Nigeria, and South Africa. Innovate UK Global Alliance Africa is a six-year project funded by UK International Development through Innovate UK and the Foreign, Commonwealth and Development Office.
- Thought Leadership: The Innovate UK family through the Reach and Engagement team and other departments engage regularly in thought leadership activities. Any activity recommended in this report should include funding for hosting events, webinars, conferences, and policy forums starting with publishing a revised version of this report.



Recommendations

In the pursuit of accelerating innovation within the field of remote sensing for plastic litter monitoring it is advisable to develop a cohesive strategy that encompasses the entire spectrum of technology readiness.

To this end, it is desirable to consolidate the actions delineated previously into an overarching funding initiative. This initiative would seek to secure the necessary resources to inaugurate a comprehensive innovation funding call. Such a call is envisioned to span the full range of projects, providing end-to-end support across the TRL spectrum from earlystage concepts to commercialisation.

This approach could well work within the The funding could be broken into two calls Contracts for Innovation initiative to include (or two phases): public-private sector entities and stimulate collaborative innovation amongst remote sensing companies that have the capability to monitor litter but currently don't utilise this or proof-of-concept studies with an ability because there is no scalable market to address. This could also create the condition for pre-procurement across public-sector • Major Projects (MP) that will offer entities and stimulate the development larger scale grants (i.e., £500K-£1m) of a market. Similarly, to the Geospatial for up to 24 months for higher TRL Commission and the UKSA, DEFRA could be the recipient of such calls, therefore supporting the development of policy commercialisation. through market/innovation-led initiatives.

Disclaimer

The findings & recommendations represented in this document were produced following an online survey & series of workshops involving independent stakeholders (Industry, NGOs, Academic/Research, Gov & Other) and the recommendations are a representation of their discussions and views.

- Kick Starter (KS) which will provide small grants (i.e., £50-£150k) over 12 months for low TRL (3-5) projects for feasibility emphasis on innovation and disruption.
- projects (6-9) for demonstrator with an emphasis on catalysing investment and

Roadmap for Actions

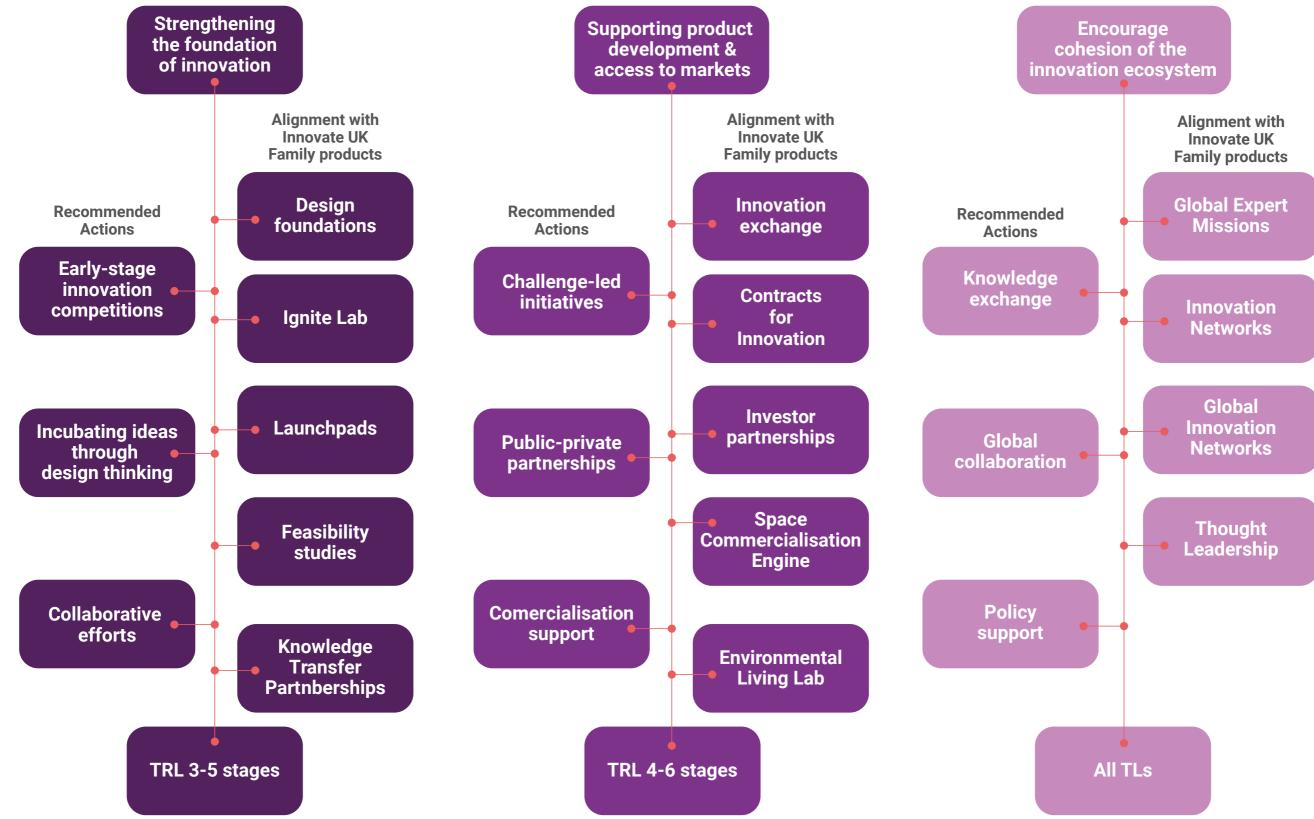


Figure 7

Infographic flow chart of recommendations to achieve objectives towards successful utilisation of remote sensing for the plastic litter issue via low TRL, high TRL and ecosystemwide interventions.

Remote Sensing in Shaping Marine Plastic Litter Policies and Innovations

82

References

Alpizar, F., Carlsson, F., Lanza, G., Carney, B., Daniels, R. C., Jaime, M., Ho, T., Nie, Z., Salazar, C., Tibesigwa, B., & Wahdera, S. (2020). A framework for selecting and designing policies to reduce marine plastic pollution in developing countries. *Environmental Science and Policy*, *109*, 25–35. https://doi.org/10.1016/j.envsci.2020.04.007

Bank, M. S., Ok, Y. S., Swarzenski, P. W., Duarte, C. M., Rillig, M. C., Koelmans, A. A., Metian, M., Wright, S., Provencher, J. F., Sanden, M., Jordaan, A., Wagner, M., & Thiel, M. (2021). Global plastic pollution observation system to aid policy. In *Environmental Science and Technology* (Vol. 55, Issue 12, pp. 7770–7775). American Chemical Society. https://doi.org/10.1021/acs.est.1c00818

Biermann, L., Clewley, D., Martinez-Vicente, V., & Topouzelis, K. (2020). Finding Plastic Patches in Coastal Waters using Optical Satellite Data. *Scientific Reports*, 10(1). https://doi. org/10.1038/s41598-020-62298-z

CBD High-Level Panel (2014). Resourcing the Aichi Biodiversity Targets: An Assessment of Benefits, Investments and Resource needs for Implementing the Strategic Plan for Biodiversity 2011-2020. Second Report of the High-Level Panel on Global Assessment of Resources for Implementing the Strategic Plan for Biodiversity 2011-2020. Montreal, Canada

Deloitte, 2019. The price tag of plastic pollution: An economic assessment of river plastic. Report by the Deloitte Impact Foundation. 15p. www2.deloitte.com/nl/nl/pages/ sustainability/articles/the-price-tag-of-plastic-pollution

Elo S. & Kyngas H (2008) The qualitative content analysis process. Journal of Advanced Nursing 62(1), 107–115 doi: 10.1111/j.1365-2648.2007.04569.x

Gill, J., Faisal, K., Shaker, A., & Yan, W. Y. (2019). Detection of waste dumping locations in landfill using multi-temporal Landsat thermal images. *Waste Management and Research*, *37*(4), 386–393. https://doi.org/10.1177/0734242X18821808

Jambeck, J. R., Geyer, R., Wilcox, C., Siegler, T. R., Perryman, M., Andrady, A., Narayan, R., & Law, K. L. (2015). Plastic waste inputs from land into the ocean. *Science*, *347*(6223), 768–771. https://doi.org/10.1126/science.1260352

Kataoka, T., Hinata, H., & Kako, S. (2012). A new technique for detecting colored macro plastic debris on beaches using webcam images and CIELUV. *Marine Pollution Bulletin*, *64*(9), 1829–1836. https://doi.org/10.1016/j.marpolbul.2012.06.006

Lanorte, A., De Santis, F., Nolè, G., Blanco, I., Loisi, R. V., Schettini, E., & Vox, G. (2017). Agricultural plastic waste spatial estimation by Landsat 8 satellite images. *Computers and Electronics in Agriculture*, 141, 35–45. https://doi.org/10.1016/j.compag.2017.07.003

Lau, W. W. Y., Shiran, Y., Bailey, R. M., Cook, E., Stuchtey, M. R., Koskella, J., Velis, C. A., Godfrey, L., Boucher, J., Murphy, M. B., Thompson, R. C., Jankowska, E., Castillo, A. C., Pilditch, T. D., Dixon, B., Koerselman, L., Kosior, E., Favoino, E., Gutberlet, J., ... Palardy, J. E. (2020). Evaluating scenarios toward zero plastic pollution. *Science*, *369*, 1455–1461. https://www.science.org/doi/10.1126/science.aba9475

Newing H (2011) Conducting research in conservation: social science methods and practice. Routledge, New York, NY

Papachristopoulou, I., Filippides, A., Fakiris, E., & Papatheodorou, G. (2020). Vessel-based photographic assessment of beach litter in remote coasts. A wide scale application in Saronikos Gulf, Greece. *Marine Pollution Bulletin, 150.* https://doi.org/10.1016/j. marpolbul.2019.110684

Sasaki, K., Sekine, T., Burtz, L. J., & Emery, W. J. (2022). Coastal Marine Debris Detection and Density Mapping With Very High Resolution Satellite Imagery. *IEEE Journal of Selected Topics in Applied Earth Observations and Remote Sensing*, *15*, 6391–6401. https://doi. org/10.1109/JSTARS.2022.3193993

Website Links

Landsat

https://landsat.gsfc.nasa.gov/satellites/landsat-8/

SkySat https://earth.esa.int/eogateway/missions/skysat

Rapid Ete https://earth.esa.int/eogateway/missions/rapideye

Sentinel-2A and 2B https://sentinel.esa.int/web/sentinel/missions/sentinel-2

SkyflowX

https://skyflox.eu/project-air-sos-airborne-satellite-observation-strategies-for-marine-littermonitoring/

Plastic-i https://www.plastic-i.com/

Argans https://marineplastic.argans.co.uk/

Pixalytics https://www.pixalytics.com/

Vito Remote Sensing https://remotesensing.vito.be/

LifeLema https://www.lifelema.eu/en/ The Marless Project https://programming14-20.italy-croatia.eu/web/marless

Preventing Plastic Pollution www.preventingplasticpollution.com/

EU Marine Strategy Framework Directive https://eur-lex.europa.eu/legal-content/EN/TXT/?uri=CELEX%3A32008L0056

EU Plastic Strategy https://environment.ec.europa.eu/topics/plastics_en

OSPAR https://www.ospar.org/

GESAMP http://www.gesamp.org/

Digital Twins of the Ocean https://digitaltwinocean.mercator-ocean.eu/

Open-geospatial consortium https://www.ogc.org/

UNEP https://www.unep.org/explore-topics/oceans-seas/what-we-do/addressing-land-basedpollution/global-partnership-plastic

Remote Sensing in Shaping Marine Plastic Litter Policies and Innovations

Appendix A

COMPANY NAME	COMPANY LOCATION	ORGANISATION CATEGORY
4EI	International	Industry
Abhyuday Bharat Mega Defense Cluster	International	Industry
Air & Space Evidence	United Kingdom	Industry/Business
AIR Centre	International	Research Technology Organisation/Government/ NGO
Animal Philanthropy Partnership	International	Other
Apem Itd.	International	Industry
ARGANS Ltd	South West	Industry/RT0
Arribada Initiative	UK Wide (based in more than one region)	Industry/RTO/GOV/NGO
Avient Cooperation	International	Industry
Beibu Gulf University	International	Academia
Biome Bioplastics	South East	Industry
BlueGreen Labs	International	Other
Bond Morgan	UK Wide (based in	Other
	more than one region)	
Bournemouth University	UK Wide (based in	Academia
	more than one region)	
British Antarctic Survey	International	Government/NGO
Business Finland	International	Government/NGO
Cambridge Consultants	International	Industry
CAPAS	International	Industry
Cardiff University, UK	Wales	Academia
CEAB-CSIC	Spain and anywhere	Research
Centre for Environment, Fisheries and Aquaculture Science (Cefas)	East Anglia	Government/NGO
CGG Satellite Mapping	International	Industry
Ciimar	International	Academia
City Interaction Lab	International	Government/NGO
CNR-IFAC	Italy	Research
CNRS	France	Research
COFFEE NET AMIR , HOME	International	Other
CONISMA	International	Academia

COMPANY NAME	COMPANY LOCATION	ORGANISATION CATEGOR
Connected Conservation Foundation	International	Government/NGO
Coventry University	West Midlands	Academia
Cultivocean	While I'm based in Berlin, the startup I'm associated with has its roots in the UK.	Other - early-stage startup
Cyprus University of Technology	Greece-Cyprus	Research
Dept. For Environment, Food & Rural Affairs	UK Wide (based in more than one region)	Government/NGO
Environment Agency Abu Dhabi	International	Government/NGO
Environment and Health Association for Development and Peace	Tunisia	NGO
EOC TECHNOLOGY	International	Research Technology Organisation
Fauna & Flora	International	Government/NGO
Fila Surface Care Products Itd	International	Industry
GalaxEye Space	International	Industry
GlobalTrust	International	Industry
GMV	International	Industry
Helmholtz Centre Potsdam - GFZ German Research Centre for Geosciences	Potentially worldwide	Research
Heriot-Watt University	UK	Research
Huhtamaki	International	Industry
HVM Catapult	UK Wide (based in	Research Technology
	more than one region)	Organisation
Hydro Informatics Unit, Assam Water Centre,Govt. Of India	International	Government/NGO
Icoteq Ltd	South West	Industry
Innoflair	International	Industry
Innovate UK Business Connect	UK Wide (based in more than one region)	Industry

COMPANY NAME	COMPANY LOCATION	ORGANISATION CATEGORY
Institute of Vietnamese Studies and Development Science -	International	Academia
, Vietnam National University, Hanoi		
Institute of zoology	UK Wide (based in more than one region)	Academia
Interdisciplinary Centre of Marine and Environmental Research	International	Research Technology Organisation
ISA	International	Academia
IUK	UK Wide (based in more than one region)	Government/NGO
Ixion Innovation (not for profit), part of Shaw Trust	UK Wide (based in more than one region)	Industry
Kenyatta University	International	Academia
KPLC	UK Wide (based in more than one region)	Government/NGO
LAMCE/Aquamet	International	Research Technology Organisation
Lancaster University	North West	Academia
Latam Business	UK Wide (based in more than one region)	Other
Limosaero Limited	East Anglia	Industry
Lionlandscapes	International	Government/NGO
LitterLotto (litter aware ltd)	International	Industry
Loop Recyclers Tech	International	Industry
Malawi-Liverpool Wellcome	International	Academia
Programme		
Marble	South West	Industry
Mechanizm Design Ltd.	East Anglia	Industry
Ministry of Housing and Land Use Planning	International	Government/NGO
Mizkan EU	International	Industry

COMPANY NAME	COMPANY
Moderate Ltd	North Wes
Mott Macdonald	UK Wide (I
	more than
Independant	Internation
Independant	Internation
Independant	Internation
Newcastle University	UK, Englar
Ngai pe	UK Wide (I
	more than
Northumbria University	North East
Nottingham Trent University	East Midla
NWU	Internation
ONE. CONGO	Internation
ONE. Sustainability Fund	UK Wide (I
	more than
Open Earth Foundation	Internation
Oxfordshire County Council	South Eas
Packamama	London
Pixalytics Ltd	South Wes
Plastecowood	UK
Plastic-i	South Eas
Ploughshare	South Eas
Plymouth Marine Laboratory	South Wes
PML Applications	South Wes
Private capacity	Ireland
Pure Energy (REGen) Ltd.	Scotland
QinetiQ	South Eas
Remote Sensing Technology	Internation
Center of Japan	
Retina Space	West Midla
Riverfresh	UK Wide (I
	more than

Y LOCATION	ORGANISATION CATEGORY
est	Industry
(based in	Industry
n one region)	
onal	Industry
onal	Industry
onal	Other
and	Research
(based in	Academia
n one region)	
st	Academia
ands	Academia
onal	Academia
onal	Other
(based in	Industry
n one region)	
onal	Government/NGO
st	Government/NGO
	Industry
est	Industry
	Industry/Business
st	Industry
st	Government/NG0
est	Academia
est	Research Technology
	Organisation
	Government
	Other
st	Industry
onal	Research Technology
	Organisation
llands	Research Technology
	Organisation
(based in	Industry
n one region)	

COMPANY NAME	COMPANY LOCATION	ORGANISATION CATEGORY
Satellite Applications Catapult	UK Wide (based in more than one region)	Government/NGO/RTO
Satlantis	International	Industry
SensFish Ltd	Scotland	Research Technology Organisation
South West Business Council	South West	Government/NGO
Suez Recycling & Recovery UK	UK Wide (based in more than one region)	Industry
Superorganism	International	Other
Sustainable Seas Trust	International	Government/NGO
The Responsible Plastic Management Program	International	Other
Trinity College Dublin	International	Academia
Tyrec (Pty) Ltd	International	Industry
UCC	Ghana	Research
UHI North Highland	UK and global	Research
UK Hydrographic Office	Almost global, primary nautical charting responsibility for 71 countries	Government
Ulster University	Northern Ireland	Academia
Universidade nova de Lisboa	International	Academia
Universitat Politecnica de Catalunya	International	Academia
Universitatea POLITEHNICA Bucuresti	International	Academia
University of Bremen	International	Academia
University of Bristol	South West	Academia
University of Central Lancashire	North West	Academia
University of East Anglia	United Kingdom	Research
University of Edinburgh	Scotland	Academia
University of Exeter	South West	Academia
University of Hull	Yorkshire & Borders	Academia
University of Kent	South East	Academia
University of Nottingham	International	Academia

COMPANY NAME	COMPANY LOCATION	ORGANISATION CATEGORY
Jniversity of Plymouth	UK Wide (based	Academia
	in more than one	
	region)	
Jniversity of Portsmouth	South East	Academia
Jniversity of South Florida	United States	Research
Jniversity of Southampton	South West	Academia
Jniversity of Stirling	Scotland	Academia
Jniversity of the Aegean	International	Academia
JWE	South West	Academia
Valpak Ltd	UK Wide (based in	Industry
	more than one region)	
Van Lang University	International	Academia
/ietnam National University,	International	Academia
Hanoi		
WRAP	International	Government/NGO
ENİ KURULACAK UZAY	International	Academia
ÜNİVERSİTESİY		
York St John University	Yorkshire & Borders	Academia
Zane Sustainable Ventures	London	Other
Zero Waste Maldives	International	Government/NGO
Zoological Society of London	International	Government/NG0

Appendix B

Survey Questions

- 1. Name:
- 2. Organisation:
- 3. Email:
- 4. Role:
- 5. What field of work are you in (e.g. researcher, industry, government)?
 - a) Research
 - b) Industry/Business
 - c) Government
 - d) NGO
 - e) Other: [Open text box]
- 6. In which country is your work based or which country does it primarily affect?
 - a) [Open text box]
- 7. What is your work's main focus:
 - a) Using existing or developing new remote sensing technologies to research plastic litter.
 - b) Using the results of plastic litter studies to create or investigate guidance, ideas, actions or policy for businesses, governments, or other groups.
 - c) Using remote sensing to build a product or service related to plastic litter
 - d) Funding organisations/individuals who research or mitigate plastic litter problems e) Other:
- 8. Which remote sensing techniques or data analysis methods do you use or are you developing, if any?
 - a) [Open text box]
 - b) Does not apply to me


- 9. For which groups do you create or investigate guidance, ideas, actions, or policy, if any?
 - a) Government
 - b) Industry/business
 - c) NGO
 - d) Academia/research institution
 - e) Other:
 - f) Does not apply to me
- 10. Are the results of your work public? If yes, please, provide publicly available links to your project(s):
 - a) Yes
 - b) No
 - c) [Open text box for people to input links]
- 11. What do you think are the current top three challenges to working in your area of remote sensing and plastic litter? a) [Open text box]
- 12. What do you think would be the top three priority actions, interventions, or innovations problems?
 - a) [Open text box]
- 13. In your opinion, where is additional funding most needed?
 - a) Feasibility Studies
 - b) Adapting or developing new technologies, including raising Technology Readiness Levels
 - c) Building new products
 - d) Raising awareness or demonstrating currently employed technology or guidance/ policy solutions
 - e) Creating new policy/guidance/actions
 - f) Please explain why: [Open Text box]
- 14. Are there any other peers/colleagues/organisations you suggest we contact to further our investigation?

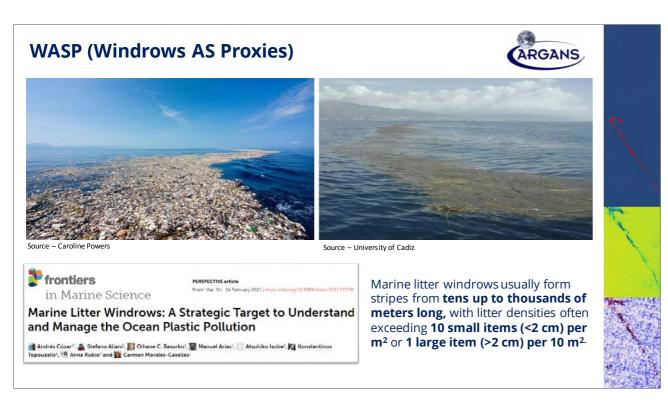
[Open text box]

that would help improve your area of work and help understand or mitigate plastic litter

Appendix C

Highlighted case study 1 - WASP



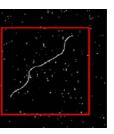


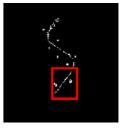
WASP (Windrows AS Proxies) frontiers PERSPECTIVE article Front Mar Sci. 24 Febr in Marine Science Marine Litter Windrows: A Strategic Target to Understand and Manage the Ocean Plastic Pollution 📸 Andrés Cózar², 🔔 Stefano Aliani², 🔜 Oihane C. Basurko¹, 📓 Manuel Arias¹, 📃 Atsuhiko Isobe¹, 🙀 Konstantinos Topouzelis¹, 🏙 Anna Rubio¹ and 🎬 Carmen Morales-Caselles¹

WASP Processor Logic	
Marine debris detector	Win
Developed building on previous marine plastic project work.	Deve train
 Input the Land and Cloud-masked S2 product. Apply WASP Spectral Index (WSI) to all pixels within image. Mask out pixels with WSI > 0. 	1. Ir 2. D 3. D to 4. D
Spectral classes	




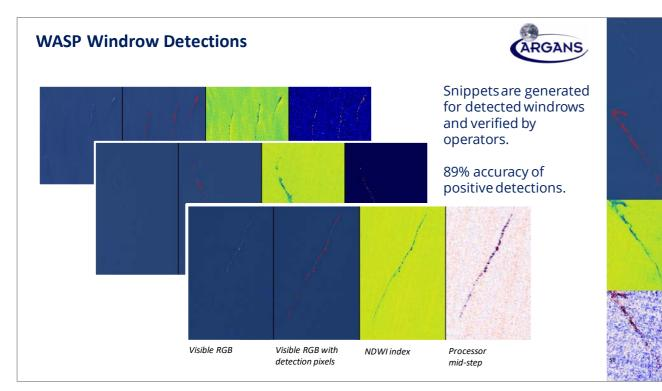
- eloped for detecting Sargassum drifts and rened on windrow data.
- Input the data from the marine debris detector Detect filaments isolated from other objects. Denoise images and vary detection parameters to enable further identifications. Detect longer filaments.

















Highlighted case study 2 - POS2IDON



- WASP makes use of both spectral indices and spacial recognition to better identify windrows and minimize false positives.
- WASP is widely applicable anywhere that Sentinel-2 images over open water can be acquired can be processed.





Thanks for listening

James Delaney


jdelaney@argans.co.uk





AIR CENTRE: EO Lab

Direct Receiving Station

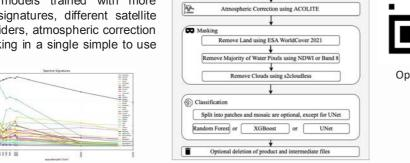


AIR CENTRE: Thematic Missions and Projects Clean and productive Resilience to coastal Improved management of Improved environmental Sustainable food bays and estuaries natural hazards production marine and coastal and maritime monitoring resources Iceland Horizon 2020 European Union Funding for Research & Innovation EEA Grants Portugal Liechtenstein



LABPLAS

- Sentinel-2 mission has been proven to detect artificial floating plastic patches in the ocean.
- This new automated pipeline based on Kikaki et al (2022) spectral library brings together several machine learning models trained with more spectral signatures, different satellite data providers, atmospheric correction and masking in a single simple to use tool.



O Search Q User Input

Proce

(t)

Region of Inte

Google Cloud or

Dow

List of Available Products

nload of Sentinel-2 Level-1C products

Data Provid







59

Δ

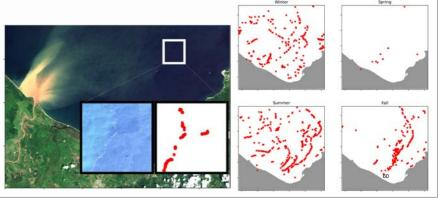
POS2IDON: Models and Results

Random Forest and XGBoost ML models show satisfactory metrics. Tests are being performed with UNet.

Image classification of a verified event in Pipeline application for the Honduras Honduras Gulf in 2020. Red dots indicate Gulf, over 1 year, after cloud and land the likely presence of Marine Debris buffering. Debris originated from detected along the river front.

MD – Marine Debris (anthropogenic plastics included).

	1	RF		×	GBoost	
Class	loU	Rec	F1	loU	Rec	F1
MD	0.68	0.83	0.81	0.73	0.84	0.84
DenseS	0.92	0.95	0.96	0.93	0.96	0.96
SpS	0.82	0.90	0.90	0.85	0.90	0.92
NatM	0.73	0.80	0.85	0.75	0.81	0.86
Ship	0.69	0.75	0.82	0.76	0.81	0.86
Clouds	0.93	0.96	0.96	0.97	0.98	0.98
MWater	0.94	0.97	0.97	0.97	0.99	0.98
SLWater	1.00	1.00	1.00	1.00	1.00	1.00
Foam	0.59	0.74	0.74	0.66	0.78	0.80
TWater	0.99	1.00	1.00	0.99	1.00	1.00
SWater	0.93	0.96	0.96	0.96	0.97	0.98
Cyanob	1.00	1.00	1.00	1.00	1.00	1.00
Noctil	0.99	0.99	0.99	0.99	1.00	1.00
Phaeoc	0.86	0.94	0.92	0.91	0.96	0.95
Average	0.86	0.91	0.92	0.89	0.93	0.94




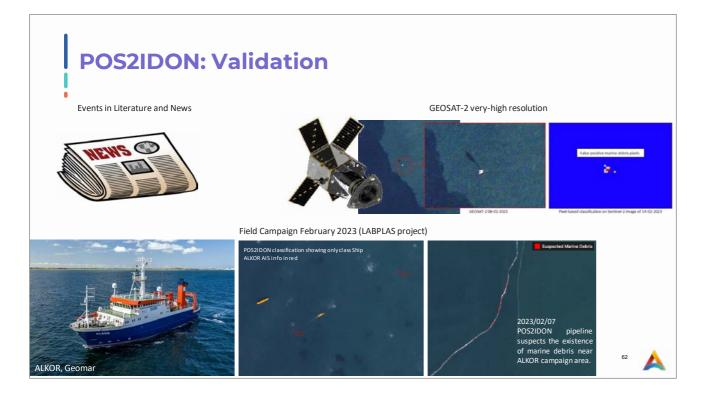
POS2IDON: More than Plastic Detection

The pipeline is being tested on several islands in the Azores within the scope of the ECOBLUE project to detect possible agglomerations of materials with potential for the development of fibers that can be transformed and used as a raw material in fabrics.



rivers accumulate along river fronts, mainly from August to March.





WHAT'S NEXT?

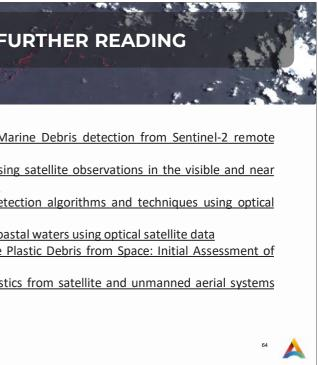
- Spectral Library: Continuous increasing of the existing MARIDA dataset with new signatures of verified events, such as oil spills...
- Field Campaigns: Process satellite data of the latest LABPLAS ALKOR field campaign (June);
- Ensemble Models: Combines multiple models in the prediction process, using an UNCERTAIN class when there is a mismatch between models;
- Other satellites: Support the classification results of the POS2IDON pipeline with sensors, such as OLCI on Sentinel-3 with 21 spectral bands and 300 meters spatial resolution, to explore proxies of marine debris.

Field Campaign June 2023 (LABPLAS project)



24.4		× 41
		REFERENCES AND F
	•	Kikaki et al, 2022. MARIDA: A benchmark for N
		sensing data
	•	Hu, 2021. Remote detection of marine debris us
		infrared spectral range: challenges and potentials
	•	Topouzelis et al, 2021. Floating marine litter de
		remote sensing data: a review
	•	Biermann et al, 2020. Finding plastic patches in coa
	•	Martínez-Vicente et al, 2019. Measuring Marine
		Observation Requirements
	•	Topouzelis et al, 2019. Detection of floating plas
		(Plastic Litter Project 2018)





Appendix D

Workshop 1 Mentimeter questions

Workshop demographics

- 1. In which sector do you primarily work? a) MULTIPLE CHOICE - BAR GRAPH
 - i) Research/Academia
 - ii) Industry/Business
 - iii) Government
 - iv) NGO
 - v) Other
- 2. What is your work's main focus?
 - a) MULTIPLE CHOICE BAR GRAPH
 - i) Using existing or developing new remote sensing technologies to research or monitor plastic litter.
 - ii) Using the results of plastic litter studies to create or investigate guidance, ideas, actions, or policy for businesses, governments, or other groups.
 - iii) Developing a product or service related to plastic litter monitoring
 - iv) Funding organisations/individuals who research or mitigate plastic litter problems
 - v) Other

Barriers

- 3. Innovation/Research: How would you rank the following as barriers to the quality of your results and your understanding of plastic litter?
 - a) RANKING BAR GRAPH WITH RANKINGS
 - i) Quality or ability of sensors or other technology
 - ii) Standardised methodologies for data collection and comparison
 - iii) Ease of managing, processing, or analysing collected data
 - iv) Ability to share data and ideas with others
- 4. Innovation/Product development: How would you rank the following as barriers to creating a product that effectively mitigates plastic waste?
 - a) RANKING BAR GRAPH WITH RANKINGS
 - i) Availability of funds to develop new products
 - ii) User adoption of the products
 - iii) Access to research findings or support to understand the plastic problems needing a solution
 - iv) Ability to understand the product effectiveness

- 5. Policymaking: How would you rank the following as barriers to creating policy for the reduction of plastic litter?
 - a) RANKING BAR GRAPH WITH RANKINGS
 - i) Ability to understand a specific plastic litter problem and craft a policy to combat it
 - ii) Ability to understand or monitor who is complying with the policy
 - iii) Ability to understand or monitor the policy's effectiveness
 - iv) Accessing the latest plastic litter research to update policies so they align with new understanding

Innovation and change

- 6. Innovation/Research: what action or change would most improve your work or increase its impact on plastic litter mitigation? a) WORD CLOUD
- 7. Innovation/Product development: what action or change would most improve your work or increase its impact on plastic litter mitigation? a) WORD CLOUD
- 8. Policymaking: what action or change would most improve your work or increase its impact on plastic litter mitigation? a) WORD CLOUD

Interaction between innovation and policy

- 9. Innovation/research: What is the greatest barrier to sharing your results with policy or guidance makers? a) WORD CLOUD
- 10. Innovation/product development: What is the greatest barrier to sharing your results with policy or guidance makers? a) WORD CLOUD
- 11. Policymaking: What is the greatest barrier to using remote sensing data to inform plastic litter policy? a) WORD CLOUD



12. To whom do you feel remote sensing data should be presented to have the greatest impact on policy or guidance-making?

- a) RANKING RANKING GRAPH
 - i) Locally to councils and regional policymakers
 - ii) Nationally to Government departments
 - iii) Internationally (i.e the UN Convention on Plastic Pollution)
 - plastic waste

Interventions

- In your opinion, where should most funding be allocated to help mitigate plastic 13. litter?
 - a) RANKING RANKING
 - i) Feasibility research to understand current opportunities and limitations
 - ii) Monitoring/data collection on plastic litter or developing new analytical techniques
 - Levels
 - iv) Building or improving products or services that allow more people or organisations to monitor plastic litter
 - v) Raising awareness about currently employed technology or guidance/policy solutions that could be adopted elsewhere
 - vi) Opening access to data and results from plastic litter research
 - vii) Creating new policies or guidance for industry or government
- 14. In your opinion, what events could facilitate the best collaboration between different stakeholders within remote sensing for plastic litter? a) RANKING - RANKING GRAPH

 - i) Webinars with experts from different sectors sharing
 - techniques
 - meetings
 - depth how the areas can help each other

Increased data sharing through centralised databases or data-sharing agreements

iv) Industries who working in plastic waste management or who want to reduce their

iii) Adapting or developing new technologies, including raising Technology Readiness

ii) Training/education opportunities to learn more about different technology/

iii) A collaborative consortium of interested parties with regularly scheduled

iv) Workshops with policymakers and those in research and innovation to discuss in

Appendix E





ARRIBADA initiative



WORKSHOP OBJECTIVES

To understand how Remote Sensing can better support policy to reduce plastic pollution

To understand what interventions are needed to stimulate the innovation value chain

To explore collaboration and knowledge exchange opportunities between all stakeholders

AGENDA FOR
Welcome to the worksh
Overview of the session
Summary of emerging t
Introduction to Miro: Ice
Introduction to Theme 1
Break (10 min)
Introduction to Theme 2
Introduction to Theme 3
Prioritisation of ideas a
Response and next step
Close

THE SESSION

op

themes and challenges

ebreaker

1 + Activity (45 min)


2 + Activity (45 min)

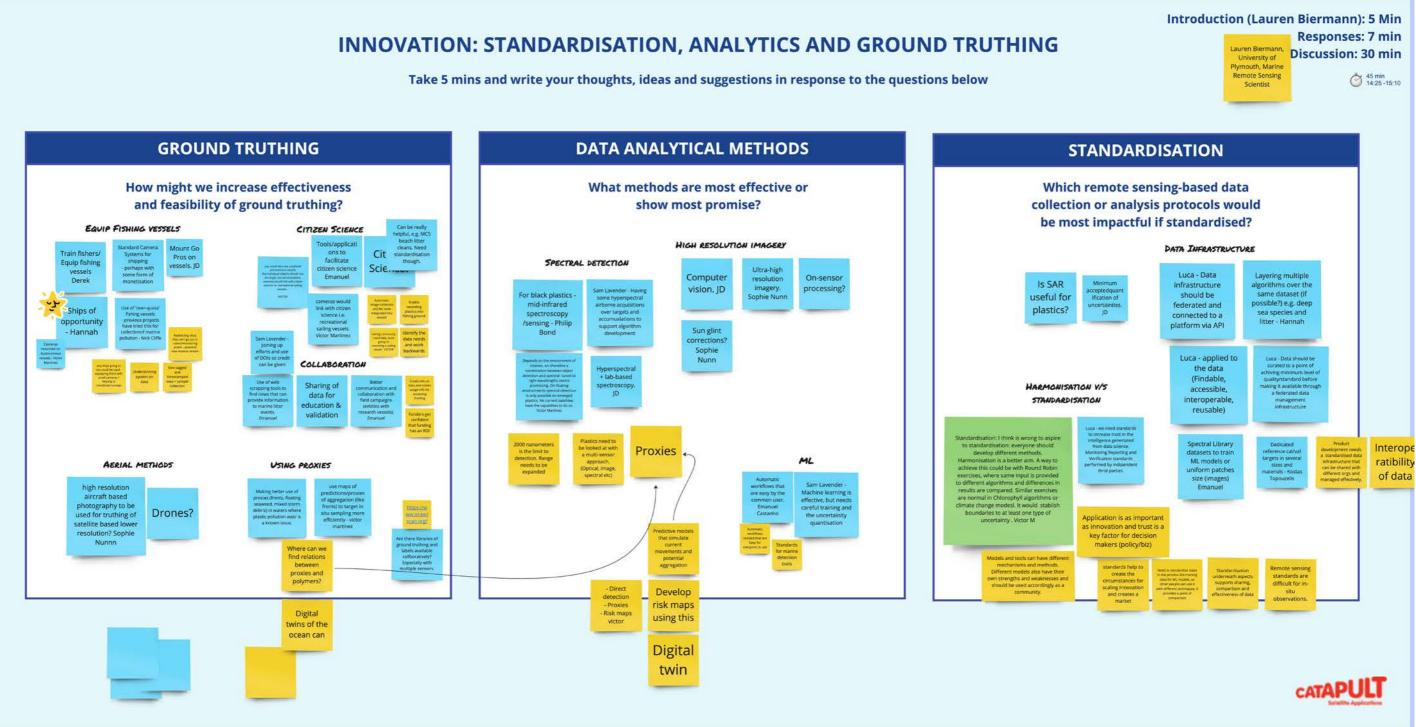
3 + Activity (30 min)

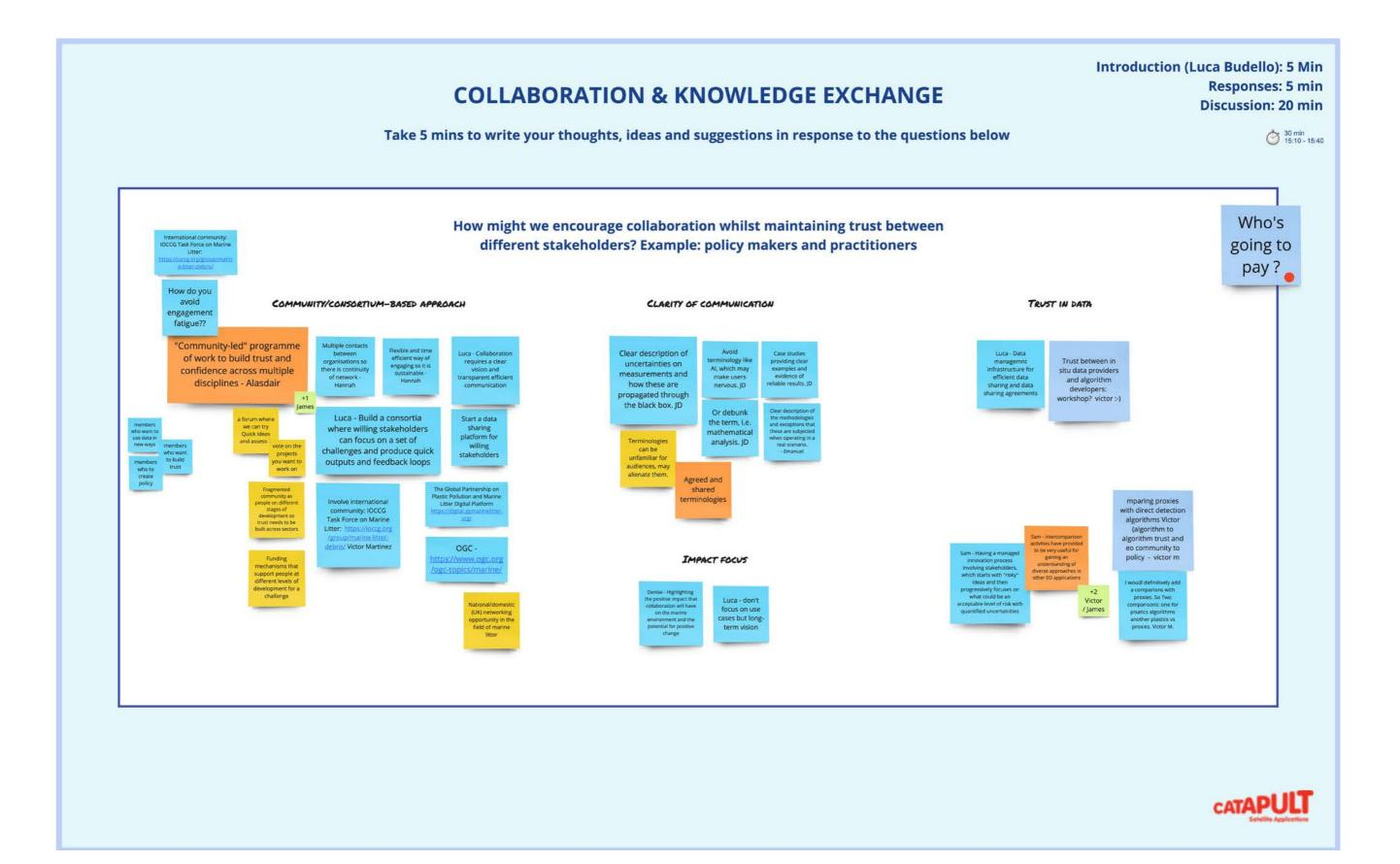
and suggestions (10 min)

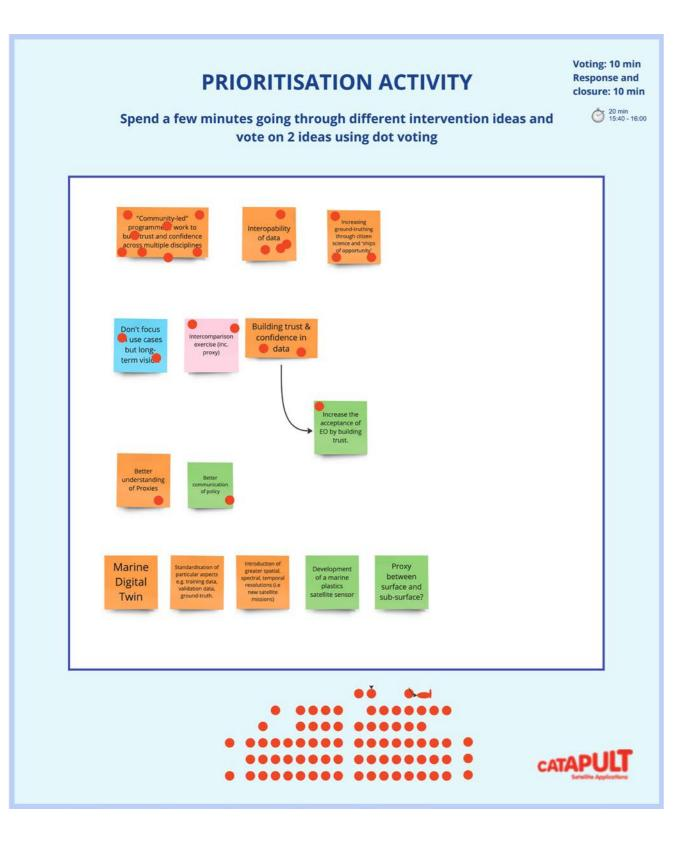
s

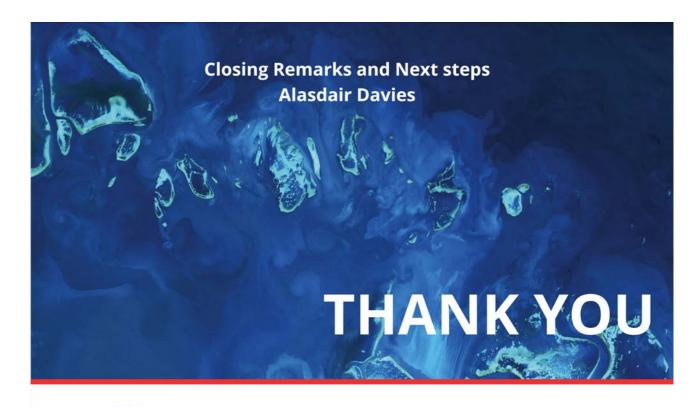














Innovate UK

ARRIBADA initiative





Appendix F

Detailed Findings

Here we present more detailed recommendations for the three sections of our roadmap:

Low TRL (TRL 3-5) - Strengthening the foundation of innovation

High TRL (TRL 6-9) - Supporting product development and access to markets

Ecosystem-Wide Interventions - Encourage cohesion of the innovation ecosystem

We also provide a table with direct quotes from scoping activity participants that support the recommendations in this section (see table).



Low TRL (3-5) Interventions

Objective

Elevate the TRL of new concepts and technologies.

Strategies

Stimulate Technology-Led Innovation

- 1. Technology Roadmapping: Encourage the development of technology roadmaps that outline the path from concept to commercialisation for promising remote sensing innovations. Roadmaps help align efforts and resources. Innovate UK Business Connect's Ignite lab and SAC's design team could tackle this by deploying design thinking to find multiple innovation pathways.
- 2. Early-Stage Research Grants: Offer research grants for early-stage projects focused on developing novel remote sensing technologies and data science techniques for plastic litter detection. This could include exploring new sensors, data processing algorithms, or data fusion methods.
- 3. Collaboration Promotion: Foster collaborations among diverse stakeholders to harness a range of expertise and resources. Consider grants for collaborative research and development (R&D).
- 4. Innovation Competitions: Organise/fund innovation competitions or challenges that incentivise the development of novel remote sensing technologies and data science techniques for plastic litter detection and monitoring.

- 5. Technology Incubators: Support technology incubators or innovation hubs dedicated to advancing remote sensing solutions for plastic pollution. These hubs can provide resources, mentorship, and collaborative opportunities to innovators and startups.
- 6. Industry Partnerships: Facilitate partnerships between research institutions and industry stakeholders. These partnerships can help translate research findings into practical applications and accelerate technology transfer. Using the KTP network to develop academia-industry projects in engineering and data science could be a solution to address many challenges through an established IUK funded innovation programme.
- 7. Blue Sky Ideas: Allocate funding to support technological advancements such as launching new satellite missions or enhancing spectral capabilities for plastic detection (e.g. black plastic). For example, work with the UK Space Agency for a joint proposal in the upcoming Comprehensive Spending Review (CSR).

High TRL (6-9) Interventions

Objective

Bridge the gap between advanced technologies and scalable products/solutions.

Strategies

Stimulate Market-Led Innovation

- 1. Challenge-Led Approaches: Embrace challenge-led initiatives tailored to address specific market needs and to ensure the relevance and applicability of remote sensing solutions. For example, Innovate UK Business Connect's Innovation Exchange open innovation platform bridges the gap between industry players with a market challenge with technology SMEs with potential solutions.
- 2. Public-Private Partnerships: Foster partnerships between public and private sectors to jointly invest in research and development efforts, share resources, and accelerate technological advancements. For example, UK's Contracts for Innovation, incentivise innovators to develop solutions aligned with public sector procurement.
- **3. Commercialisation Engines:** Promote initiatives to fund innovation for commercialisation. Consider initiatives like commercialisation engines or incubation for startups looking at developing new business models and opening new markets. For example, SAC's Commercialisation Engine that supports new businesses, aimed at accelerating innovative and commercially viable Earth Observation (EO) ideas into the market.
- 4. Product Development and Testing: Invest in rigorous product development and testing processes to ensure the reliability and accuracy of remote sensing solutions. Conduct field trials and validation studies in diverse environmental settings to demonstrate the effectiveness of the technology, increase trust and raise the TRL.

- 5. Pilot Deployments: Support pilot deployments of emerging remote sensing technologies in targeted plastic pollution hotspots. These deployments can help refine technology performance and readiness.
- 6. Technology Transfer: Facilitate technology transfer from research institutions and government agencies to commercial entities. This can expedite the translation of research findings into practical solutions. KTP can be a vehicle to support innovation across academia and industry.



- 7. Ships of Opportunity: Deploy an innovation competition to advance the use of high-resolution mounted cameras on vessels, a concept known as "Ships of Opportunity." These cameras collect in-situ data to support ground truthing of remote sensing outputs, enhancing the accuracy of plastic litter detection and monitoring.
- 8. Blue Sky Ideas: Support initiatives that are building robust data-sharing infrastructure, such as "Digital Twins of the Ocean," to facilitate seamless data exchange and collaboration among stakeholders. This infrastructure can enhance data accessibility and utilisation. This may require working in collaboration with other departments of His Majesty the Government (HMG) to build joint CSR calls.



Ecosystem-Wide Interventions

Objective

Enhance the entire technological ecosystem to be more interdisciplinary and collaborative.

Strategies

Stimulate ecosystem-wide interactions:

- 1. Thought Leadership: Establish thought leadership initiatives to provide guidance and inspiration to the remote sensing technology industry. Share insights on the role of remote sensing in addressing plastic litter challenges through publications, webinars, expert discussions and policy forums.
- 2. Knowledge Sharing Events: Organise events, conferences, webinars and workshops dedicated to facilitating knowledge sharing and network building between a diverse audience. These events should aim to foster cross-disciplinary collaborations and showcase innovative projects to reduce fragmentation of the ecosystem and enhance trust across participants.



- 3. Stakeholder Engagement: Foster engagement between remote sensing technology developers, policymakers, and environmental organisations. Create platforms for industry, academia, policymakers, and NGOs to collaborate effectively. Consider Contracts for Innovation and KTPs (Knowledge Transfer Partnerships) as available products to bolster stakeholder engagement.
- 4. Enhance Interdisciplinary Collaboration: Promote interdisciplinary collaboration, such as oceanographic modelling, to develop predictive models. These models can contribute to international policy initiatives, such as the UN Plastics Treaty, by providing datadriven insights and recommendations. Innovation competitions may be set up to respond to combined policy and market challenges.

- 5. International Collaboration: Encourage international collaboration and data sharing to address plastic pollution on a global scale, as plastic debris is a transboundary issue. For example, Innovate UK Business Connect can support by developing Global Scoping Workshops (GSW) and Global Expert Missions (GEM) to engage industries across geographical boundaries.
- 6. Develop a Taskforce: Collaborate with relevant end users to establish a regulatory framework for the use of remote sensing technologies in plastic litter detection and monitoring. Define standards, data-sharing protocols, and compliance requirements to ensure the responsible and effective use of these technologies. This will enhance trust in the process, increase compliance and open new market opportunities. Initiatives such as OGC can provide a blueprint for an effective industry led and international taskforce to tackle technical, market and policy challenges.

7. Monitoring and Reporting

Requirements: Implement monitoring and reporting requirements for businesses and industries that may contribute to plastic pollution. Remote sensing data can play a role in verifying compliance with plastic waste reduction targets and regulations. While beyond Innovate UK's direct interventions, Innovate UK can still have a significant impact by providing valuable insights to inform policy decisions and other relevant stakeholders.

8. Capacity Building: Encourage policies that invest in capacity building and training programmes for researchers, technologists, and policymakers to enhance their understanding and utilisation of remote sensing technologies for plastic litter assessment.

INTERVENTION TYPE	RECOMMENDATION
Low TRL	Technology Roadmapping
	Early-Stage Research Grants
	Collaboration Promotion
	Innovation Competitions
	Technology Incubators
	Industry Partnerships
	Blue Sky Ideas
High TRL	Challenge-Led Approaches Public-Private Partnerships
	Commercialisation Engines
	Product Development and Testing
	Pilot Deployments
	Technology Transfer
	Ships of Opportunity

Blue Sky Ideas

125

DIRECT QUOTE FROM SCOPING ACTIVITIES

"A value chain needs to be built so there is funding for all aspects of the chain and the overall solution is commercially viable" (Survey participant) "Creation of deliberate knowledge-sharing programs in the form of training to allow the development of the technical capacity of early career researchers like me who have slightly limited technical expertise" (Survey participant) "This plastic community seems fragmented, and we need to build trust so we can create a unifying view that is not case based" (Workshop participant) "Open calls, helps translate lengthy policy documents into an easier challenge approach" (Workshop participant) "Collaboration with technology partners to innovate a device to monitor and recycle plastic litter" (Survey participant) "Develop new sensors or make available commercial remote sensing data available to researchers" (Survey participant) "Development of a satellite mission focused on plastic litter pollution with appropriate sensor resolutions (more feasibility studies like Marlise)" (Survey participant) "Develop EO payloads with specs that are aligned with the real user needs" (Survey participant) "There is an existing model for business-led collaboration, the Contracts for Innovation model, where there is a particular need to stimulate innovation specifically" (Workshop participant) "We want to see a marketplace evolving around plastic like that exists around carbon" (Workshop participant) "More access to very high-resolution SAR imaging over real-world locations of either test targets of plastic, or either, real world cases of plastic pollution. The availability of ICEYE high-res imagery is good for this, but freely-available imagery like the Copernicus programme would be helpful" (Survey participant) "Getting regulatory agency support in pitching for funding and participating in pilot/funded projects (even at no cost) e.g. looking at data collected" (Survey participant)

"Having projects that jointly involve industry and research partners is useful, because the main interest in academia is for peer-reviewed publications rather than collecting data over long period of time. In industry, publications are important but getting a system up and running and making it robust" (*Workshop participant*)

"I've heard of people using cameras on vessels to look at what is at the sea. Any ships could be equipped with cameras. This could give more data"(*Workshop participant*) "Digital twins of the ocean are already trying to create data standards so scientists' data outputs could be compatible with these larger models" (*Workshop participant*)

INTERVENTION TYPE

RECOMMENDATION

Ecosystem-Wide

Thought Leadership

Knowledge Sharing Events

Stakeholder Engagement

Interdisciplinary Collaboration

International Collaboration

Develop a Taskforce

Monitoring and Reporting Requirements

Capacity Building

DIRECT QUOTE FROM SCOPING ACTIVITES

"The market/policy needs to be aware of possibilities and then actively promote them" (Survey participant)

"Profession isolation. Very few people are working on developing or utilizing remote sensing for mapping plastics, of the few, there are very limited (if any) opportunities in the form of conferences or workshops to allow sharing of knowledge and experiences" (Survey participant)

"We need to involve in-situ people like policy makers to communicate what types of data are needed vs what scientists are producing" (Workshop participant) Apply ocean circulation, currents and surface windspeed/wave data (along with probabilistic model) as a predictor for where litter is likely to be carried. A better understanding of coastal topography and bathymetry and interaction with waves/currents/ tides as a predictor to which beaches or seabed features are particularly susceptible to accumulations of litter (Survey participant)

"Encourage collaborations and exchange visits. In addition, creating unique funding opportunities to allow researchers to procure data or equipment might also help. Related to the same, creating mechanisms for renting out equipment, especially between the global north and south, it can help a lot" (Survey participant)

"We must not think in isolated spaces, but if we are thinking of a whole line from research to policy, we need some kind of large-scale structure that can be shared between stakeholders and effectively managed" (Workshop participant)

"If you can make your intervention at the coast before it goes out to sea, you can mitigate it before it disperses into the ocean and becomes bio-fouled and sinks. Greater potential for impact with coastal monitoring" (Workshop participant) "Global policy and integrating remote sensing technologies as potential solutions" (Survey participant)





CONTACT Luca Budello Innovate UK Business Connect

Denise Goldsmith Knowledge Transfer Manager - Marine Plastics Innovate UK Business Connect

Innovate UK drives productivity and economic growth by supporting businesses to develop and realise the potential of new ideas.

We connect businesses to the partners, customers and investors that can help them turn ideas into commercially successful products and services and business growth.

We fund business and research collaborations to accelerate innovation and drive business investment into R&D. Our support is available to businesses across all economic sectors, value chains and UK regions.

Innovate UK is part of UK Research and Innovation.

For more information visit ukri.org/councils/innovate-uk/

Follow us



Telephone: 01793 361000 Email: support@iuk.ukri.org ukri.org/councils/innovate-uk/

© 2024 Innovate UK part of UK Research and Innovation. All rights reserved

Knowledge Transfer Manager - Geospatial Insights